Coastal -The Berwickshire Coast

walkit

Check out the Paths around Eyemouth booklet and the Berwickshire Coastal Path at www.scotborders.gov.uk/walking

Some locations on the coast have some easy access. Sea views, villages, harbours, historic locations, and wildlife may be seen in this area.

Locations include:

Cove Harbour - Parking area allows for coastal views.

Burnmouth - Park at Lower Burnmouth to watch birds at the rocky shore. Picnic tables.

Further information: please see the Paths around Eyemouth booklet and the Berwickshire Coastal Path at www.scotborders.gov.uk/walking



1. Cove Harbour 2. Sculpture 3. Burnmouth harbour 4. Lobster Creel 5. Luckenbooth at Coldingham Car park 6.7. Coldingham Priory 8. Common Blue butterfly

Coastal 1

Coastal -**Coldingham Priory**

walkit

Start finish and Parking Coldingham Village Car park

Distance: 200m

coastal sites

viewpoint

Facilities

car parking

toilets

visitor information

disabled parking

maritime museum

业

PЬ

制色

[**•**]

seat wildlife interest

Terrain: level, hard surfaced paths Toilets: Disabled Access Toilets at Car

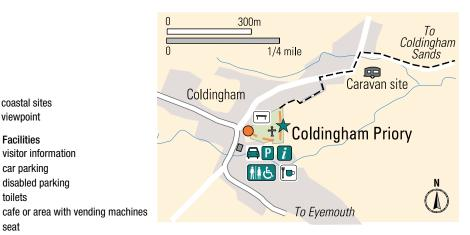
park

Coldingham Priory

The atmospheric ruins of Coldingham Priory represent nearly 1000 years of unbroken worship. A church was founded here in 1098 by King Edgar I of Scotland, possibly on the site of an earlier Anglo-Saxon monastery. Edgar's church grew into a priory, and its community lived in Coldingham for 400 years. The Priory was largely destroyed by Oliver Cromwell in the 17th century.

Further information:

www.rcahms.gov.uk www.coldingham.info



© Crown copyright and database right 2012. All rights reserved. Scottish Borders Council Ordnance Survey Licence LA100023423.



Coastal - Coldingham Sands

walkit

Coldingham Sands is a sheltered sandy beach. The sand stretches for a kilometre within the bay and there are rocky shores at either end of the beach.

Start and finish: Disabled parking at Coldingham Sands.

Distance: 100metres

Terrain: Paved path to paved viewpoint

area and bench.

Parking: General parking including some disabled parking near beach. Disabled parking is available for 2 cars at the bottom of the steep tarmac road beyond the gate (which is open at all times).

Toilets: Disabled access RADAR toilet. Facilities: Picnic tables, Bench seats, Seasonal café. Information panels are at a suitable height for wheelchair users.

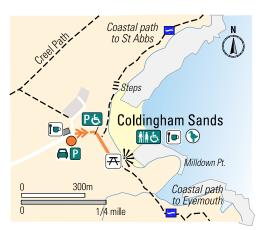
Accessibility

Sand on the beach is deep and very soft and wheelchair wheels are liable to sink into this. Other paths around the beach are low level with some steep and rough sections.

How to get there: A regular bus service from Berwick-upon-Tweed: where there is a railway station. The local bus stops at Eyemouth, Coldingham Village and St Abbs Village.

There is an unclassified road from Coldingham Village to Coldingham Bay.

For more information visit: www.scotborders.gov.uk



© Crown copyright and database right 2012. All rights reserved. Scottish Borders Council Ordnance Survey Licence LA100023423.

Route Information

suggested route - mainly hard surfaced, wide, level path other mainly hard surfaced, wide, level path

other path

steps

steep gradient

viewpoint

Facilities

visitor information

■ car parking

disabled parking

toilets

cafe or area with vending machines

picnic area

 \Box seat

wildlife interest

Coastal 3

Coastal - St Abbs - Eyemouth **Voluntary Marine Reserve**

walkit

St Abb's Nature Centre and Eyemouth **Voluntary Marine Reserve**

The area of the marine reserve is shown on the map on page 34. It includes the sea area by St Abbs, Coldingham and Eyemouth.

For more information visit:

www.marine-reserve.co.uk



- 1. Coldingham Sands 2. Disabled Parking 3. At the accessible picnic area
- 4. Small Copper butterfly 5. Crab 6. Starfish 7. Beadlet anemone 8. Sea urchin









Coastal - St Abb's Head **Nature Reserve - Starney Bay**

walkit

Rocky headland, grassland, cliffs. Paths from the car park to Starney Bay are wide, hard and fairly level. This provides access to view birds. How to get there -St Abb's Head is off A1107, 2miles North of Coldingham

Start and finish: St Abb's Head car park (wheelchair users may park in the area below buildings where there is a hard level path to toilets, tearoom and craft shops.)

Distance: 1/2 mile/1km

Terrain: Fairly level countryside paths. Parking: Nature Reserve Car Park with no special provision.

Toilets: Wheelchair access toilet near

visitor centre

Facilities: Picnic tables, cafés.

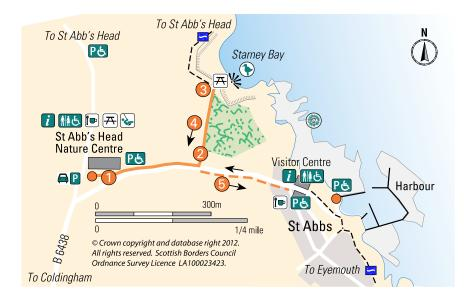
- 1. Follow the path alongside a field to the corner.
- 2. Turn left to continue alongside a wall.

- 3. As you reach the cliff area take care and look out for seabirds such as fulmars and kittiwakes from the viewpoint.
- 4. Retrace your steps to return.
- 5. To extend your walk and visit the St Abbs Visitor Centre cross the road and follow the path to the top of the village and return.

Note: disabled visitors may drive to the Lighthouse car park (far end of the Reserve) to see views of the sea.

National Trust for Scotland

Countryside Ranger Rangers Cottage Northfield St Abbs Berwickshire TD14 5QF Tel/Fax 018907 71443



Route Information

suggested route - mainly hard surfaced, wide, level path other path

viewpoint

Facilities

visitor information

car parking

disabled parking

toilets

cafe or area with vending machines

picnic area

wildlife interest

voluntary marine reserve

on a high point at the top of the village. It was created in 2011 and is based in the former village hall. There are displays, artefacts and interactive exhibits covering a broad range of topics including the history, heritage, wildlife and stunning geology of the area. They have a portable ramp that

can be put in place if required.

www.stabbsvisitorcentre.co.uk

The St Abbs Visitor Centre sits

1. Bell Hill and St Abb's Head 2. Guillmots 3. At the viewpoint 4. Visitors at Starney Bay 5. Fulmar 6. Herring Gull 7,8. St Abbs Harbour















Coastal - Eyemouth Bantry and Gunsgreen House

walkit

An interesting route around this traditional fishing village. There is an array of boats and buildings to look at including Gunsgreen House.

Start and finish: Eyemouth car park by harbour.

Distance: 1mile/1.5km

Terrain: Hard surfaced level pavements

etc.

Parking: Disabled access parking places at swimming pool and at harbour car park

Toilets: Wheelchair access RADAR toilet in Evemouth, at top end of harbour. Facilities: Picnic tables, bench seats by the promenade.

- 1. With the harbour on your right follow the road around to reach the beach.
- 2. Continue along the path above the beach "The Bantry" to reach Eyemouth Swimming Pool.
- 3. Retrace your steps to return.

- 4. To go to Gunsgreen House. From the car park at the edge of the harbour by the toilets- go straight ahead to follow the harbour around with the sea on your left. Take care and be aware that this is a working harbour.
- 5. Continue over the bridge to Gunsgreen House.
- 6. Retrace your steps to return.

For more information: please see the Paths around Evemouth booklet and the Berwickshire Coastal path www.scotborders.gov.uk/walking



Gunsgreen House www.gunsgreenhouse.org

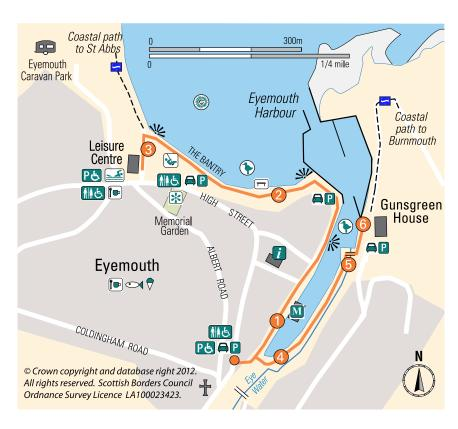


- 1. Eyemouth Harbour 2. Grey seal 3. Harbour and Gunsgreen House 4. Herring Gull
- 5. Eyemouth and Harbour from Gunsgreen









Route Information

suggested route - mainly hard surfaced, wide, level path

other path

steep gradient

viewpoint

Facilities

visitor information

car parking

disabled parking

から toilets

[D cafe or area with vending machines

 \Box seat

~ playpark

gardens

swimming pool

wildlife interest

maritime museum