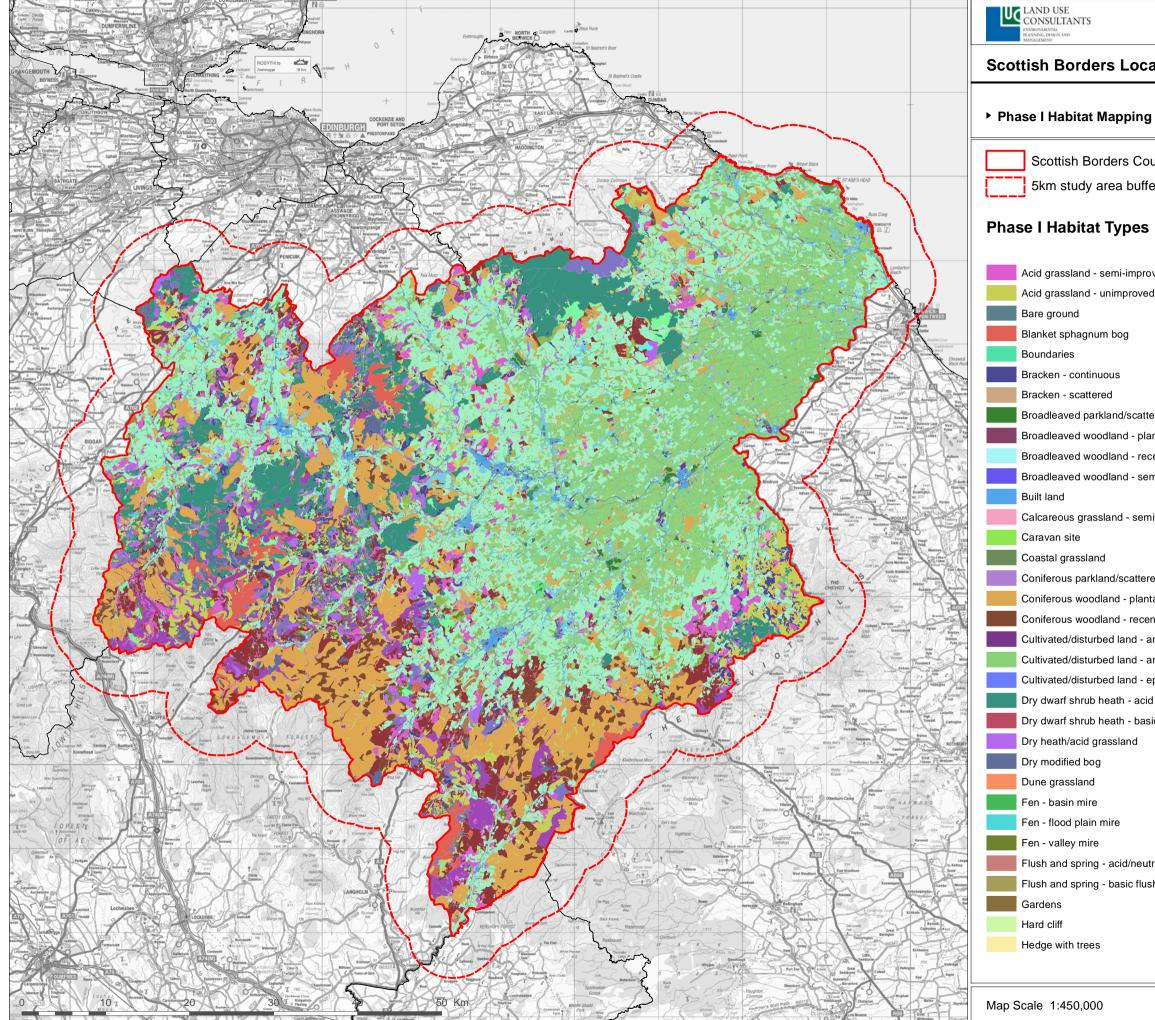


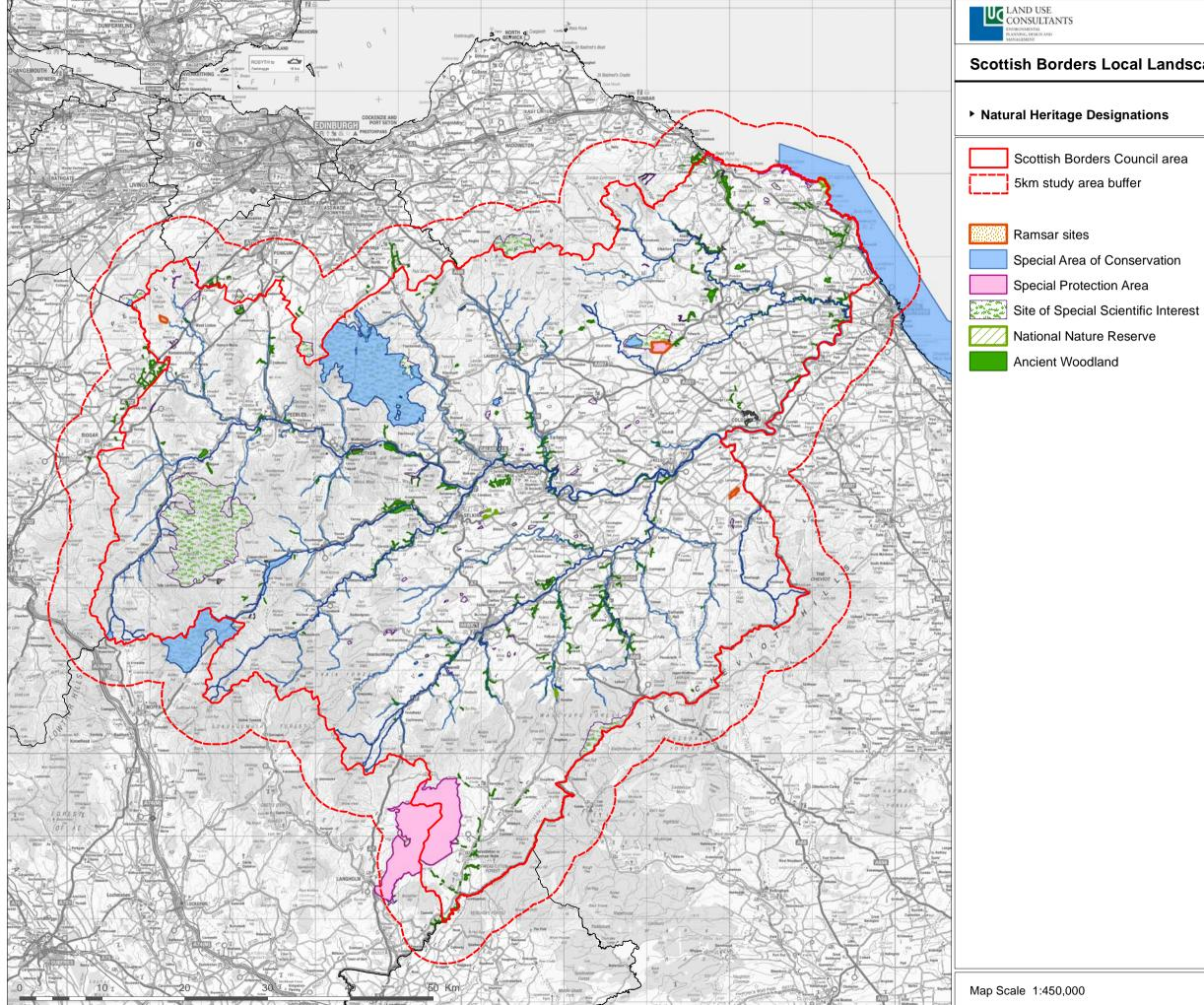
ital map data © Crown copyright 2009. All rights re



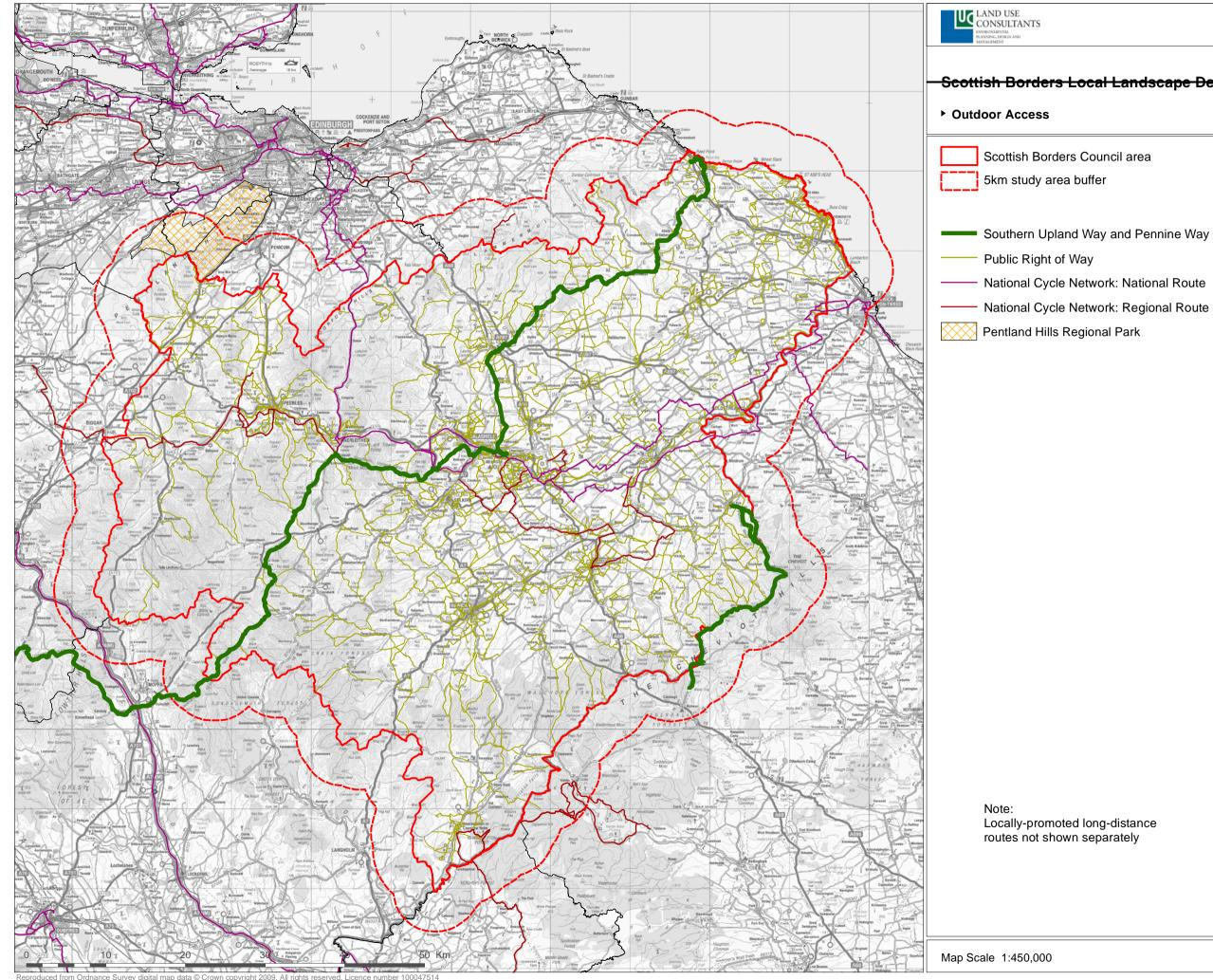
nap data © Crown copyright 2009. All rights re

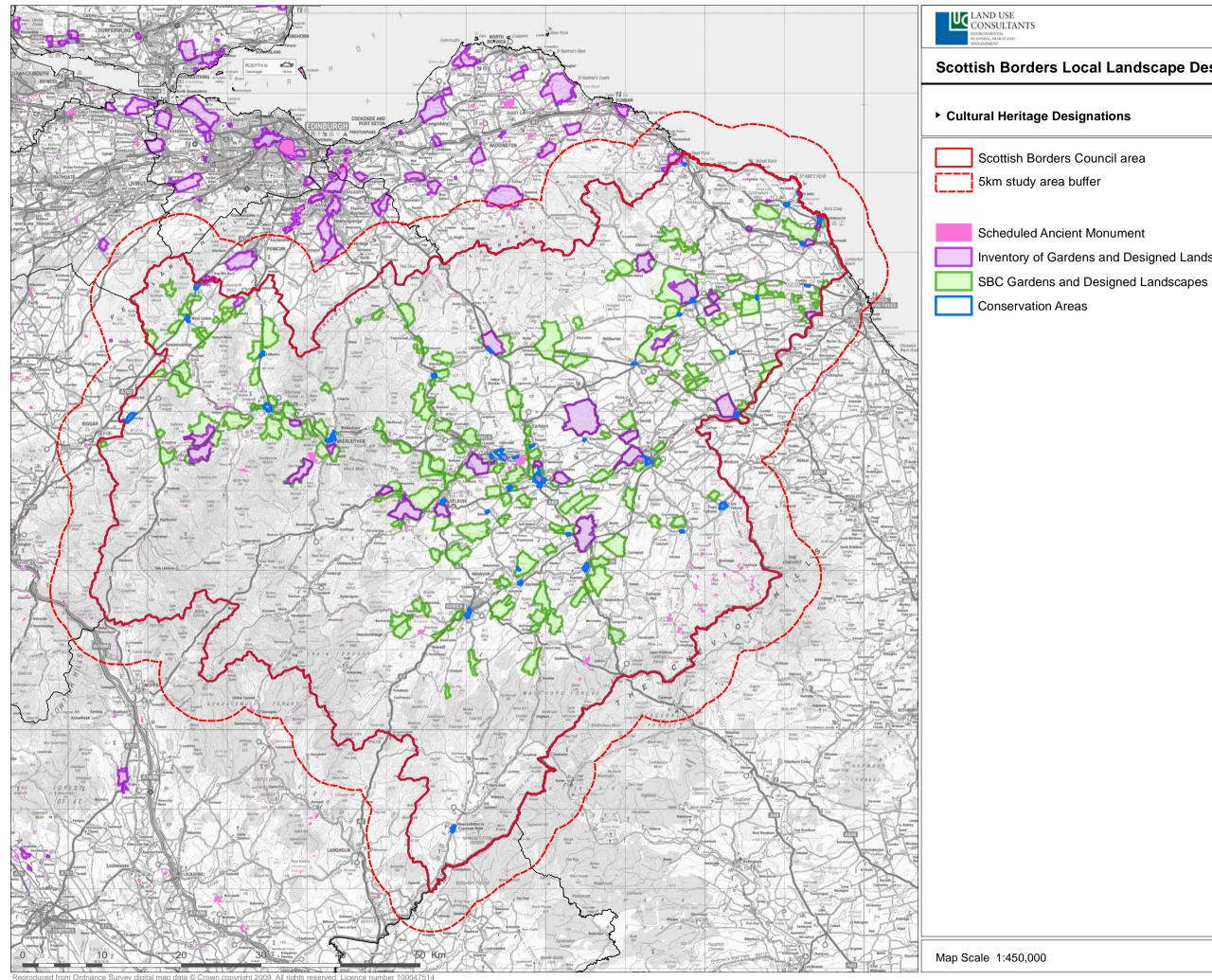
ouncil area	
fer	
3	Improved grassland
	Intact hedge
oved	Intertidal
ed	Intertidal - boulders/rocks
	Intertidal - mud/sand
	Intertidal - shingles/cobbles
	Introduced shrub
	Marginal and inundation
	Maritime cliff and slope
tered trees	Marsh/marshy grassland
lantation	 Mixed parkland/scattered trees
ecently felled	Mixed woodland - plantation
emi-natural	Montane heath/dwarf herb
	Neutral grassland - semi-improved
mi-improved	Neutral grassland - unimproved
	Other exposure - acid/neutral
	Other habitat
ered trees	Other rock exposure
ntation	Other tall herb and fern - non ruderal
ently felled	Other tall herb and fern - ruderal
amenity grassland	Poor semi-improved grassland
arable	Quarry
ephemeral/short perennial	Raised sphagnum bog
id	Recently felled woodland
sic	Refuse-tip
	Running water
	Scree
	Scree - acid/neutral
	Scrub - dense/continuous
	Scrub - scattered
	Spoil
utral flush	Standing water
ısh	Swamp
	Wet dwarf shrub heath
	Wet heath/acid grassland
	Wet modified bog

Figure 4.1

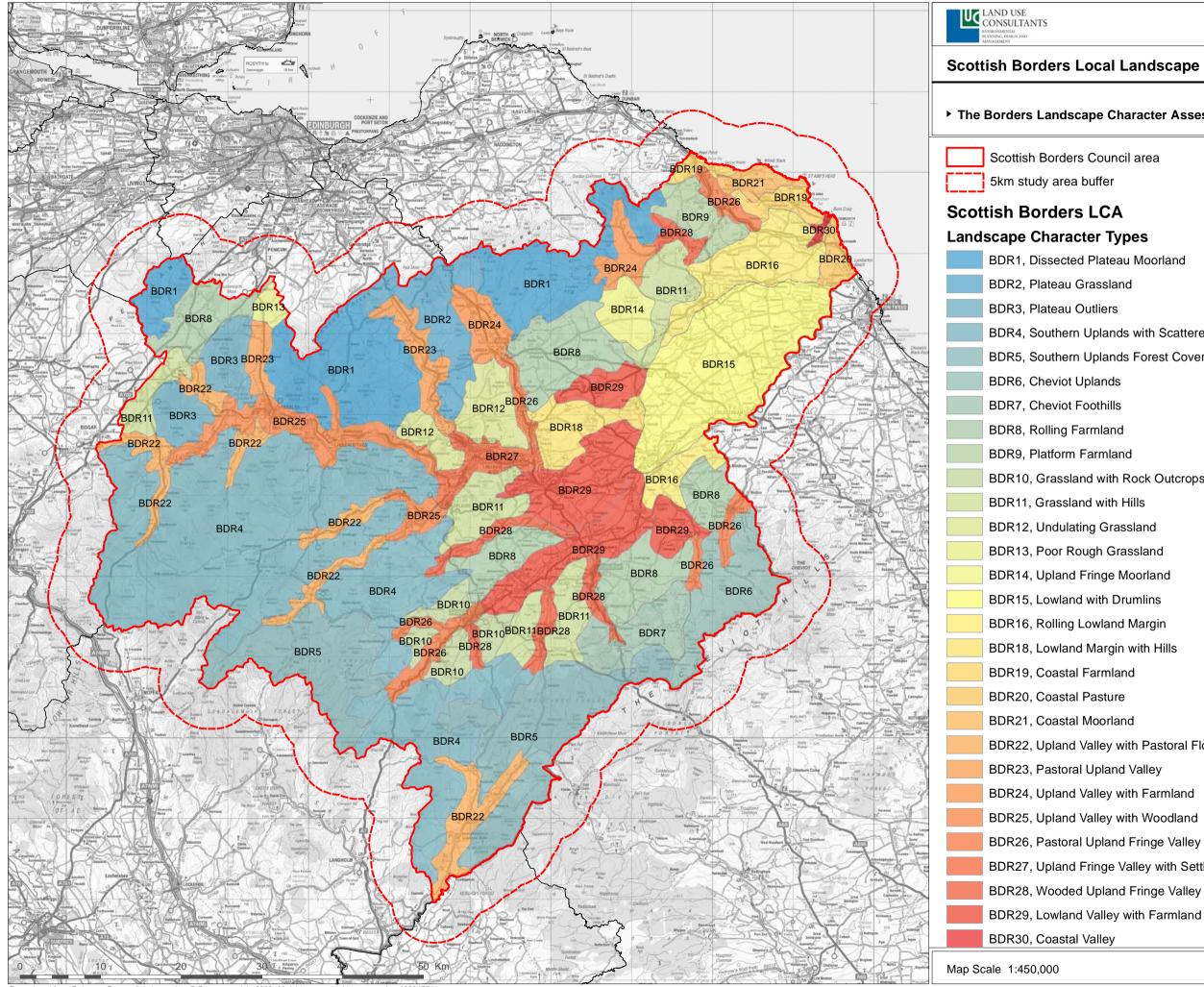


nap data © Crown copyright 2009. All rights re





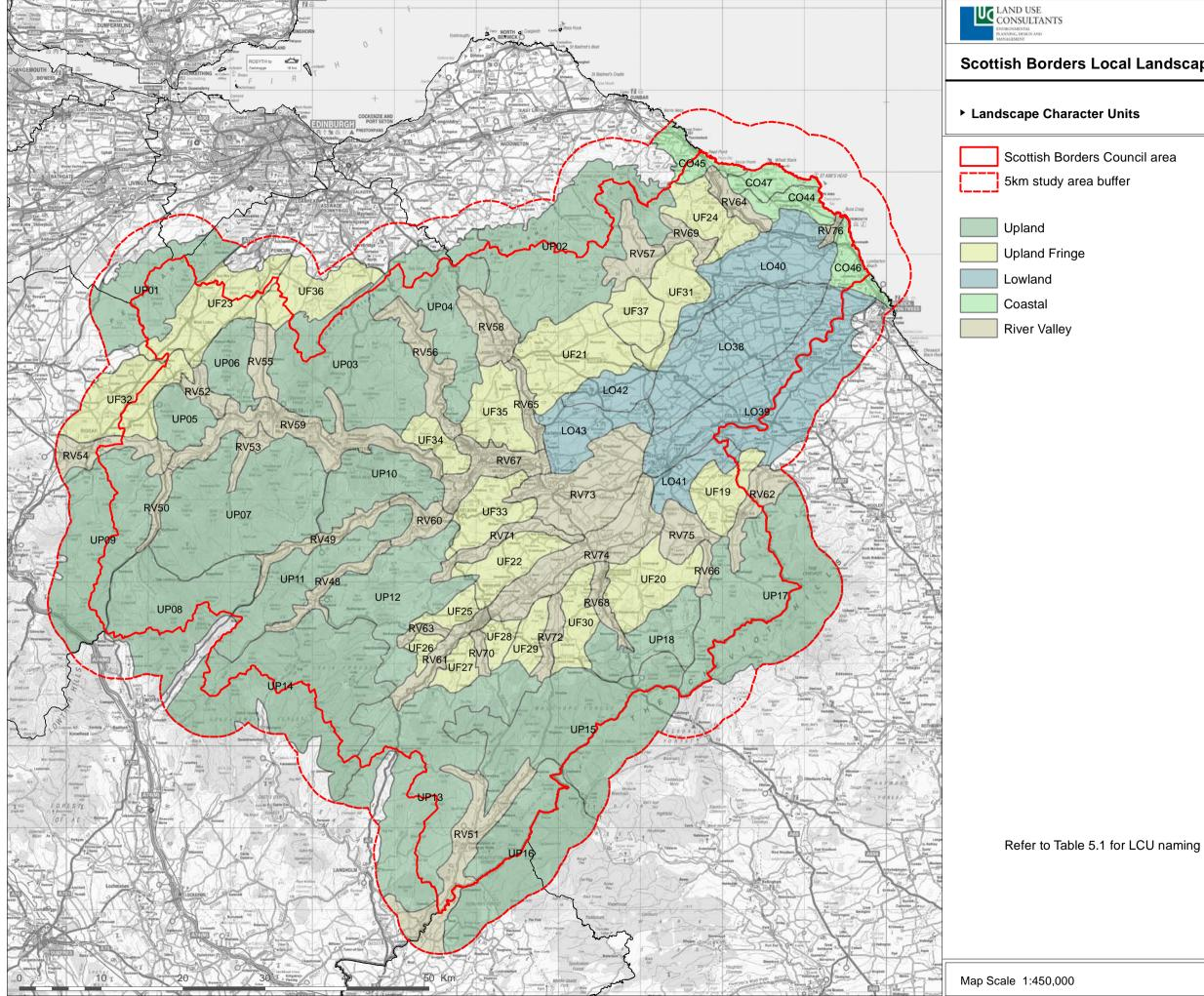
Inventory of Gardens and Designed Landscapes in Scotland



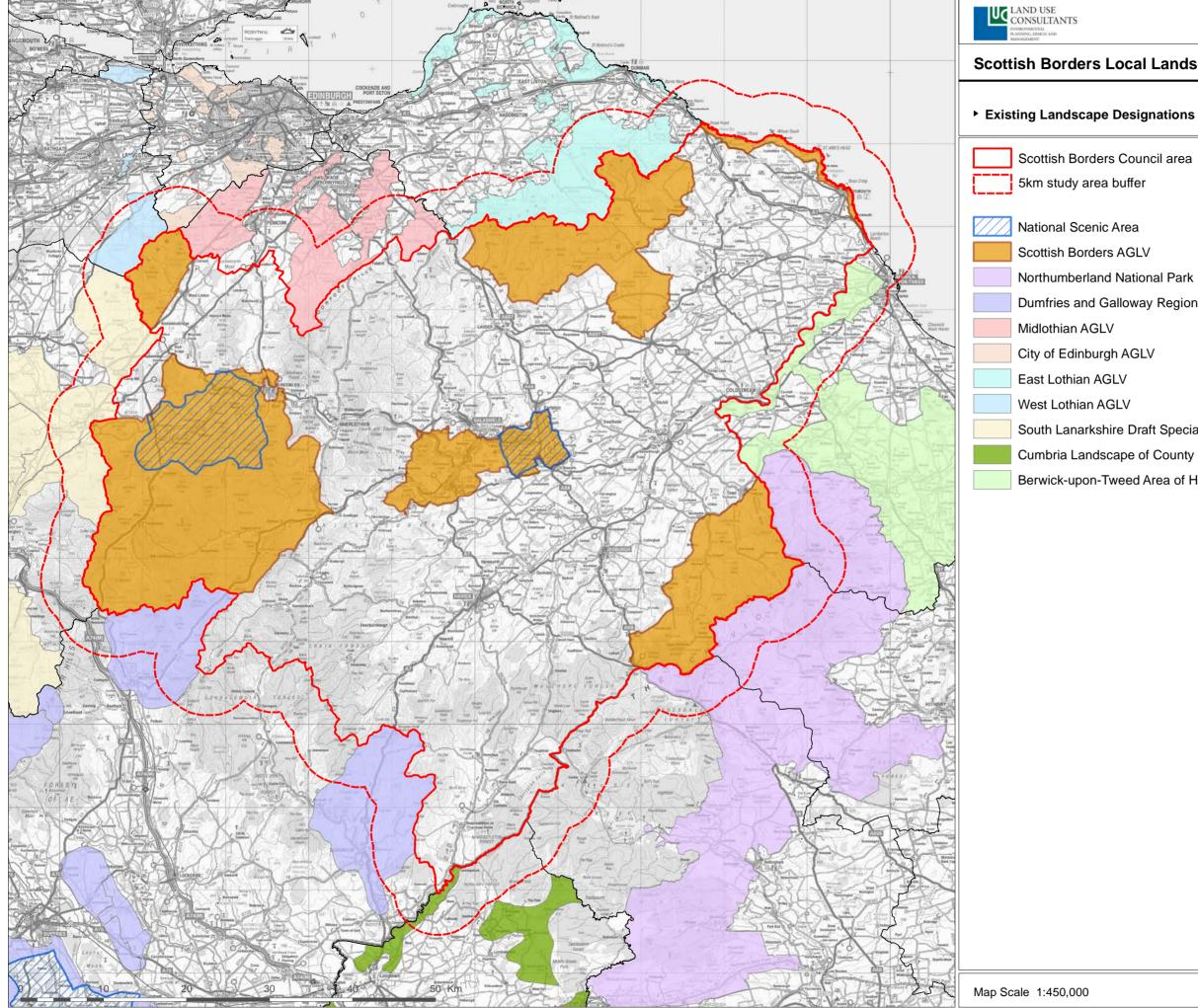
ap data © wn copyright 2009. All rights re

### The Borders Landscape Character Assessment

- BDR4, Southern Uplands with Scattered Forest
- BDR5, Southern Uplands Forest Covered
- BDR10, Grassland with Rock Outcrops
- BDR22, Upland Valley with Pastoral Floor
- BDR27, Upland Fringe Valley with Settlements
- BDR28, Wooded Upland Fringe Valley



vev digital map data © Crown copyright 2009. All rights reserved. Licence number 1



vey digital map data © Crown copyright 2009. All rights reserved. Licence nur

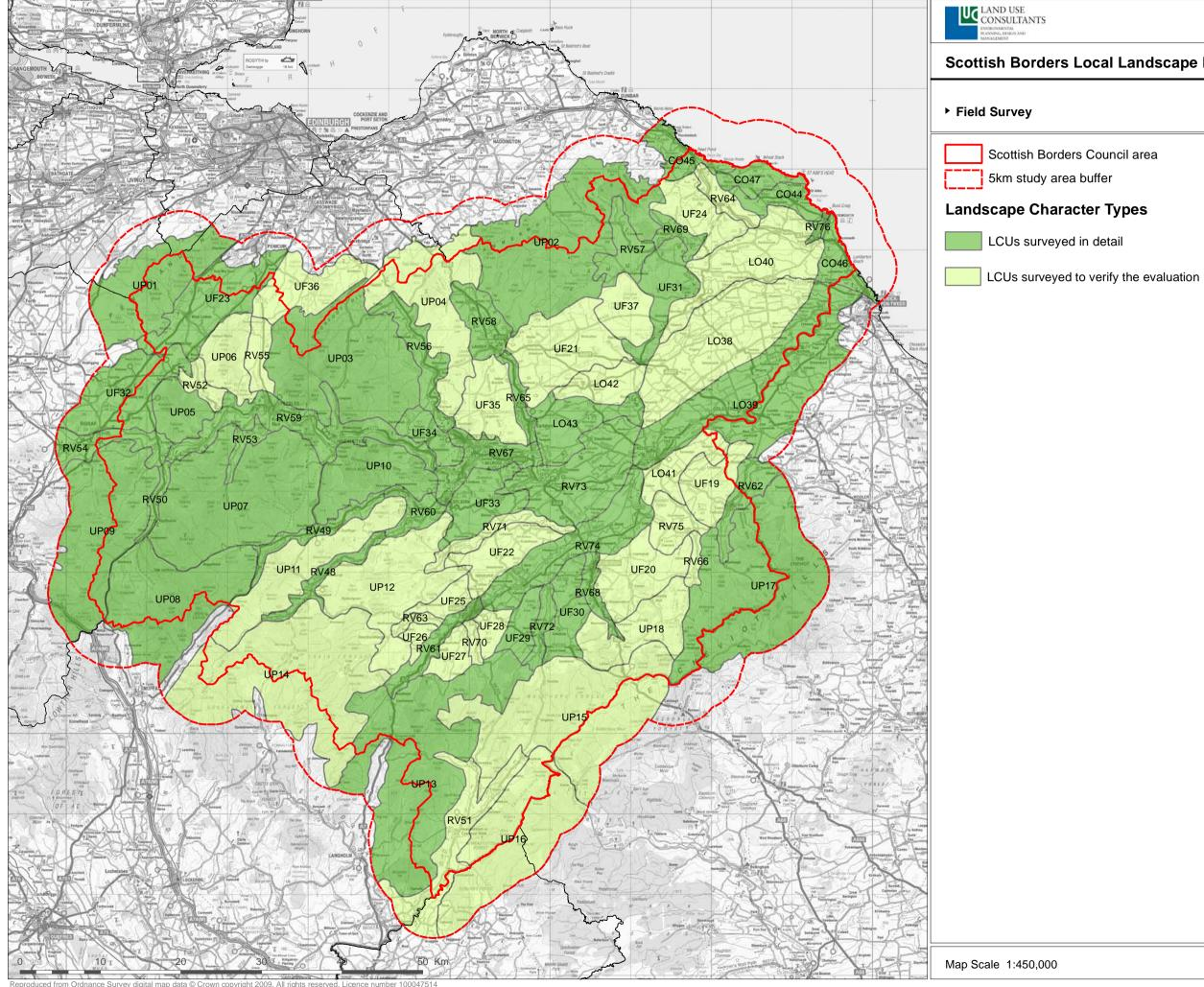
# Scottish Borders Local Landscape Designation Review

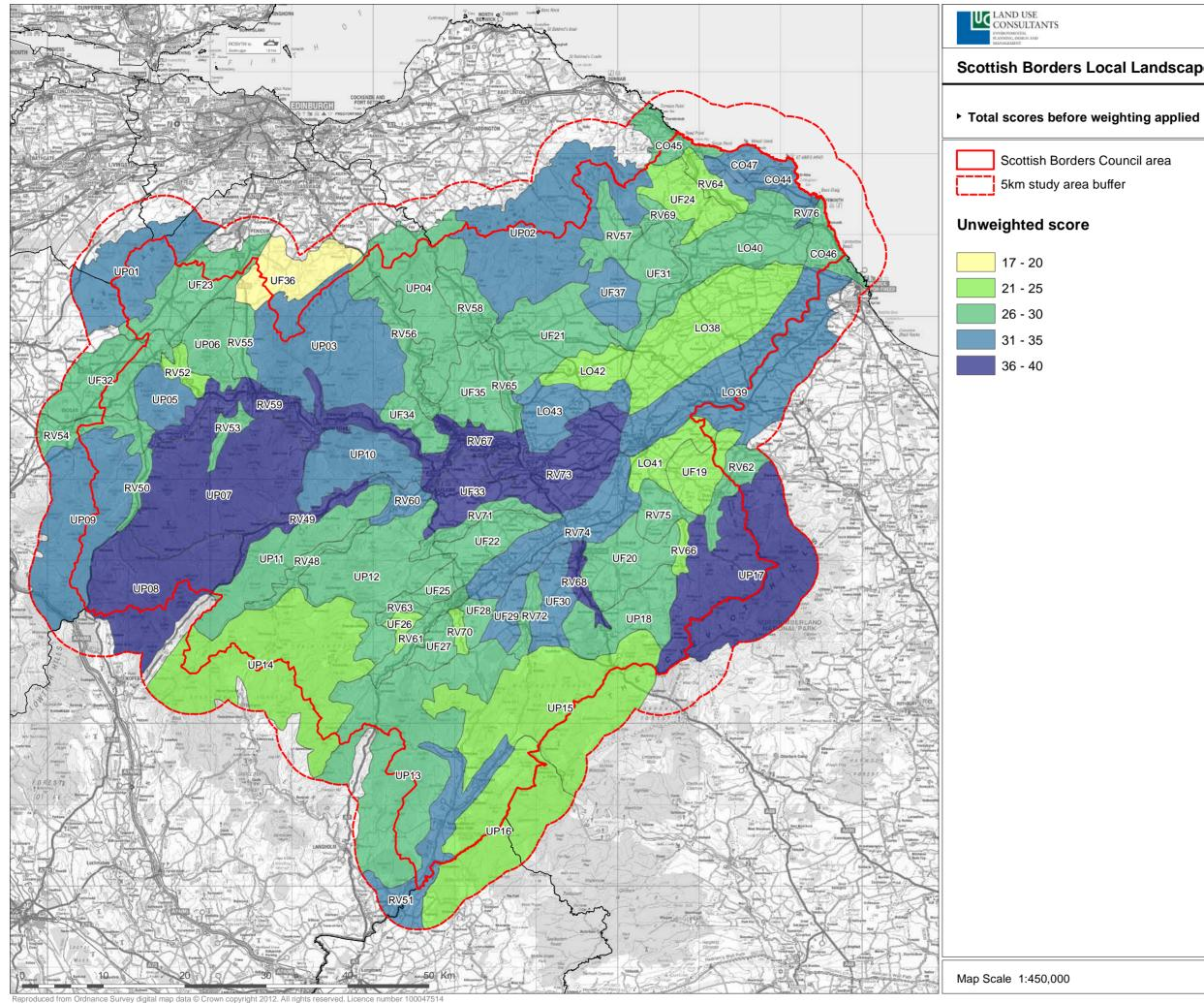
Dumfries and Galloway Regional Scenic Area

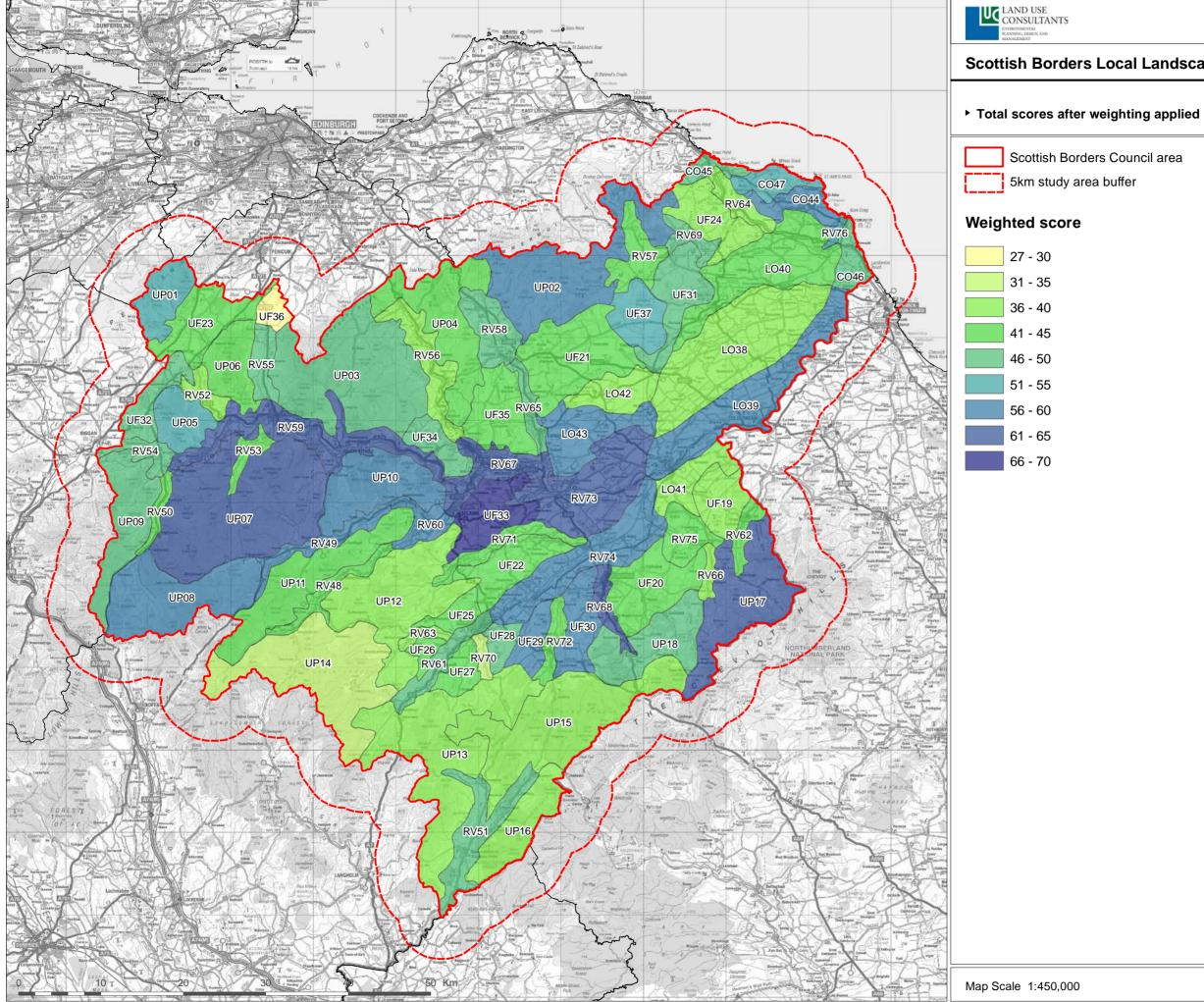
South Lanarkshire Draft Special Landscape Area

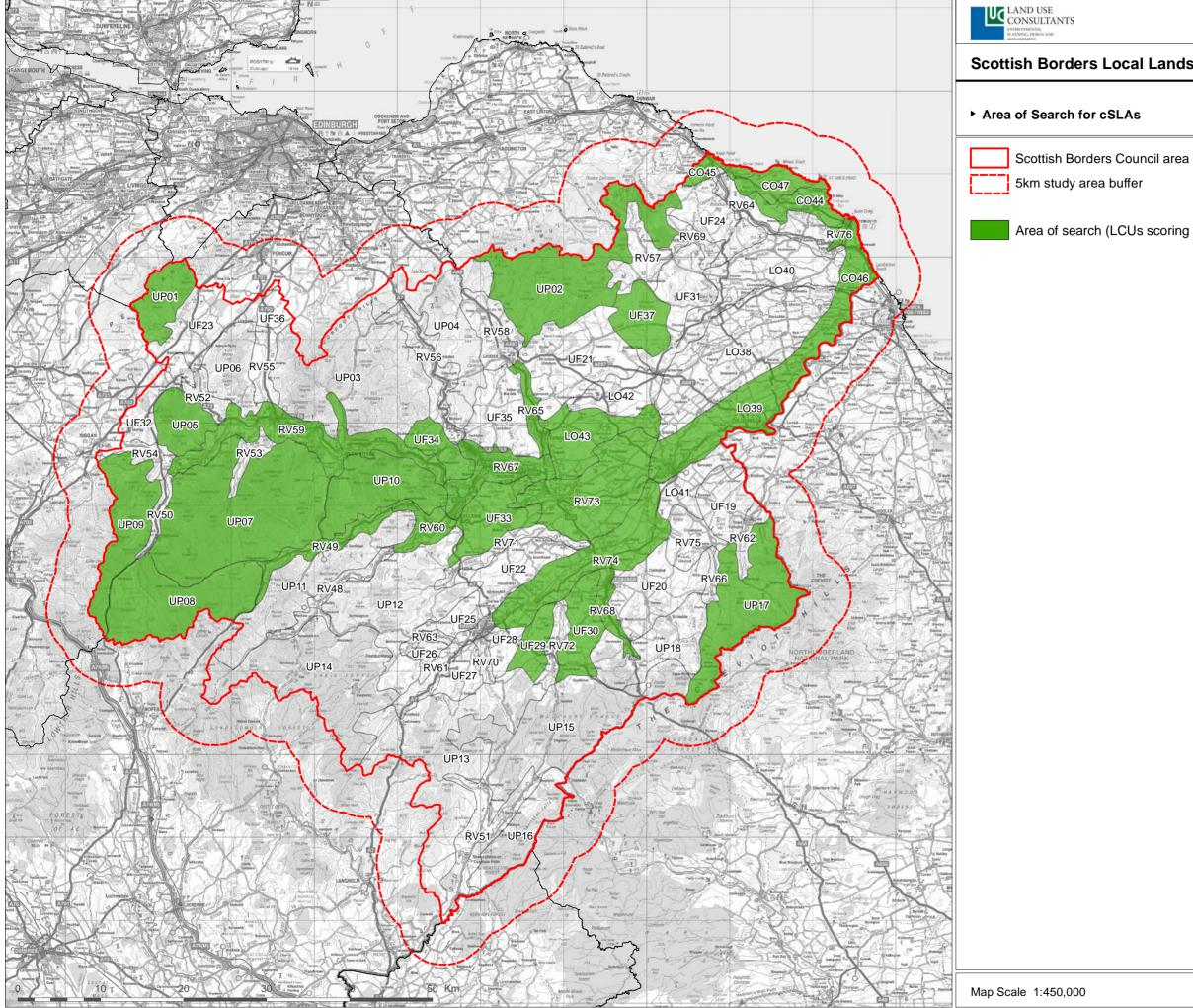
Cumbria Landscape of County Importance

Berwick-upon-Tweed Area of High Landscape Value



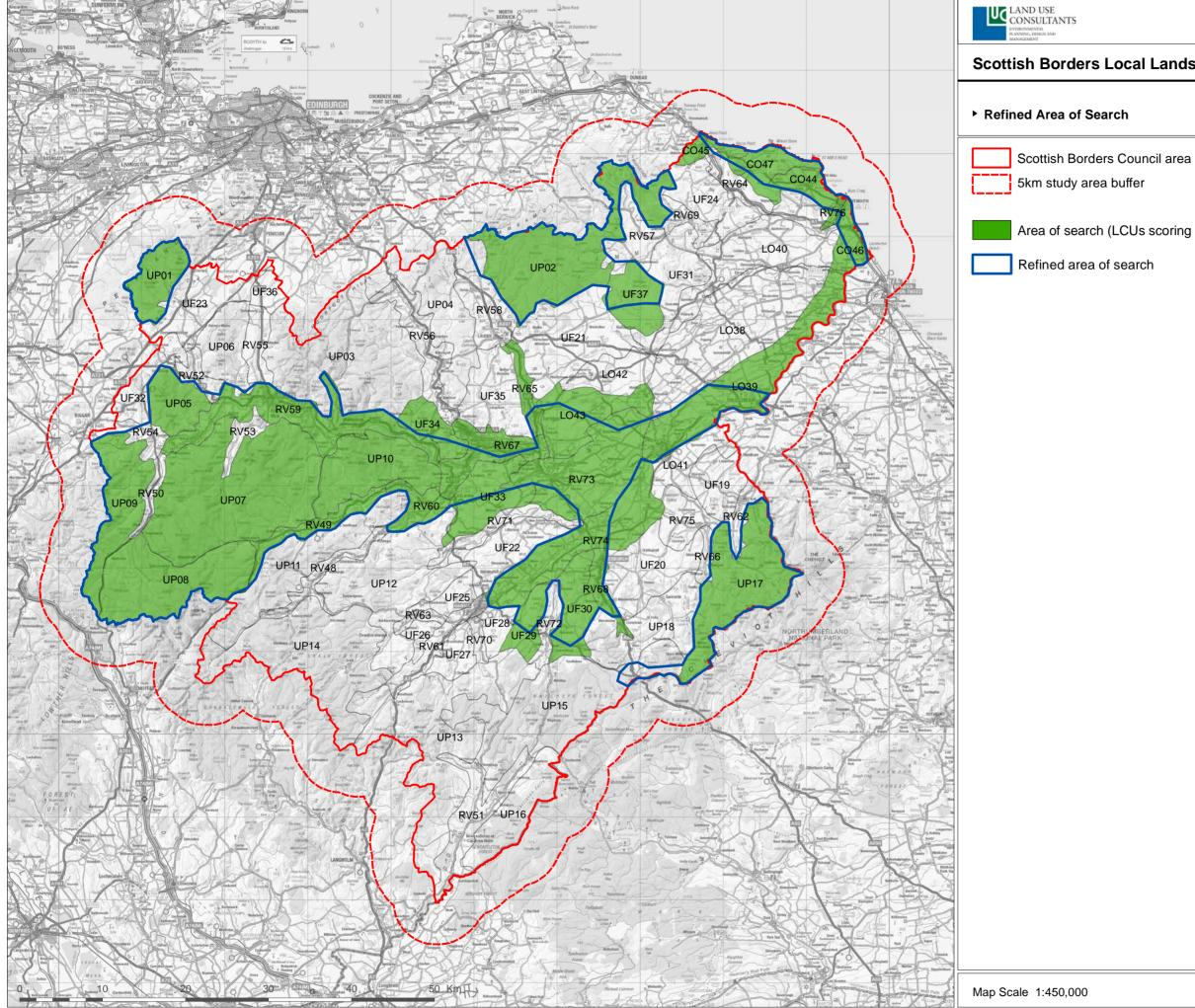






o data © Crown copyright 2012. All rights res

Area of search (LCUs scoring 50 or more)



nce Survey digital map data © Crown copyright 2009. All rights reserved. Licence number 100047514

Area of search (LCUs scoring 50 or more)