Appendix G: Quality / Value Maps (Document 2 of 2)

Settlements:

Jedburgh Kelso

Kirk Yetholm

Ladykirk

Lanton Lauder

Leitholm Lilliesleaf

Longformacus

Maxton Melrose Midlem

Minto

Morebattle

Nether Blainslie Newcastleton

Newstead

Newtown St Boswells

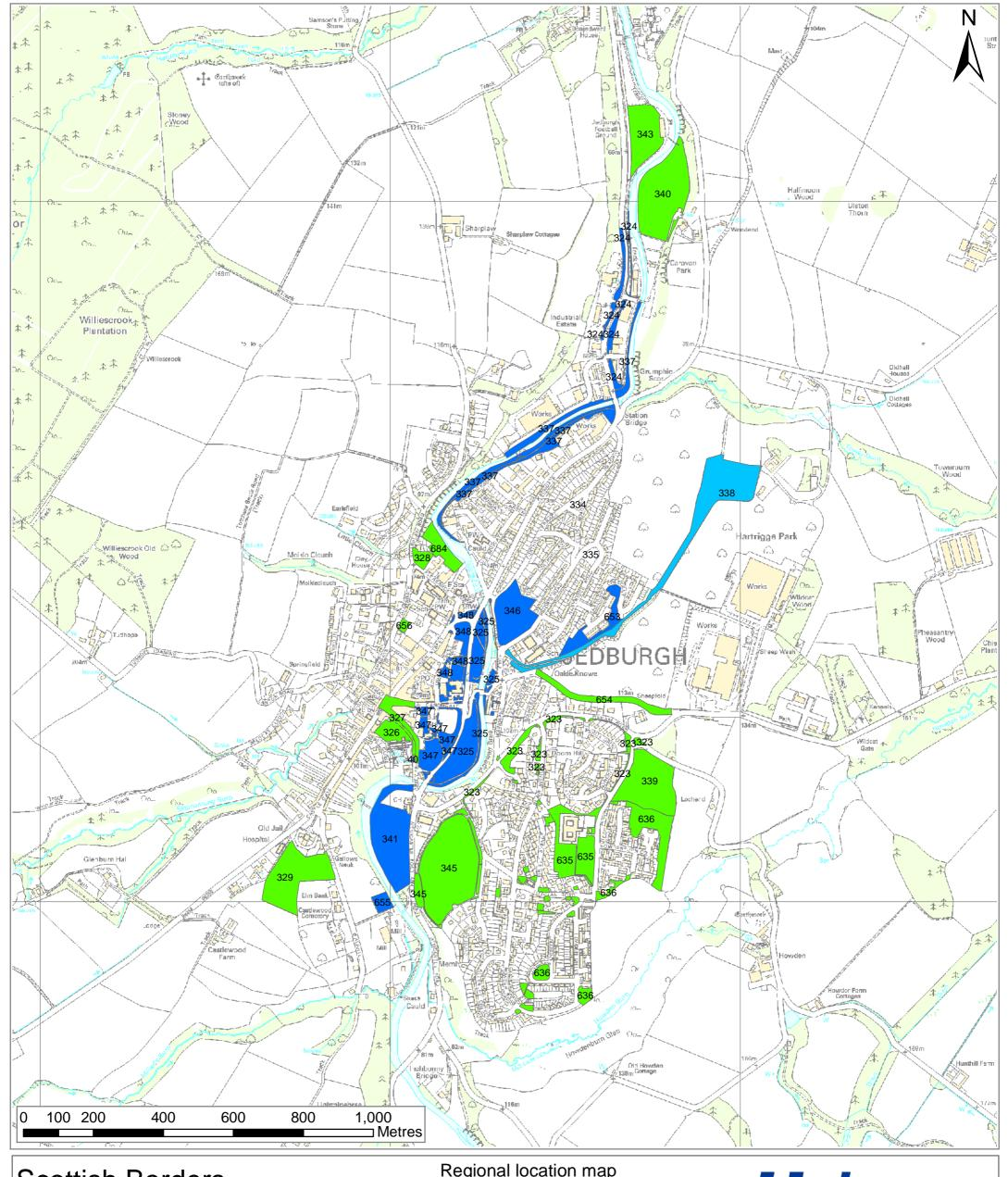
Nisbet Oxton Paxton Peebles Preston Redpath Reston

Romannobridge

Roxburgh
Selkirk
Skirling
Smailholm
Sprouston
St Abbs
St Boswells

St Boswells Stitchill Stow Swinton Traquair Tweedbank Walkerburn West Linton

Westruther Whitsome Yarrowford



Scottish Borders Open Space Audit **Jedburgh**

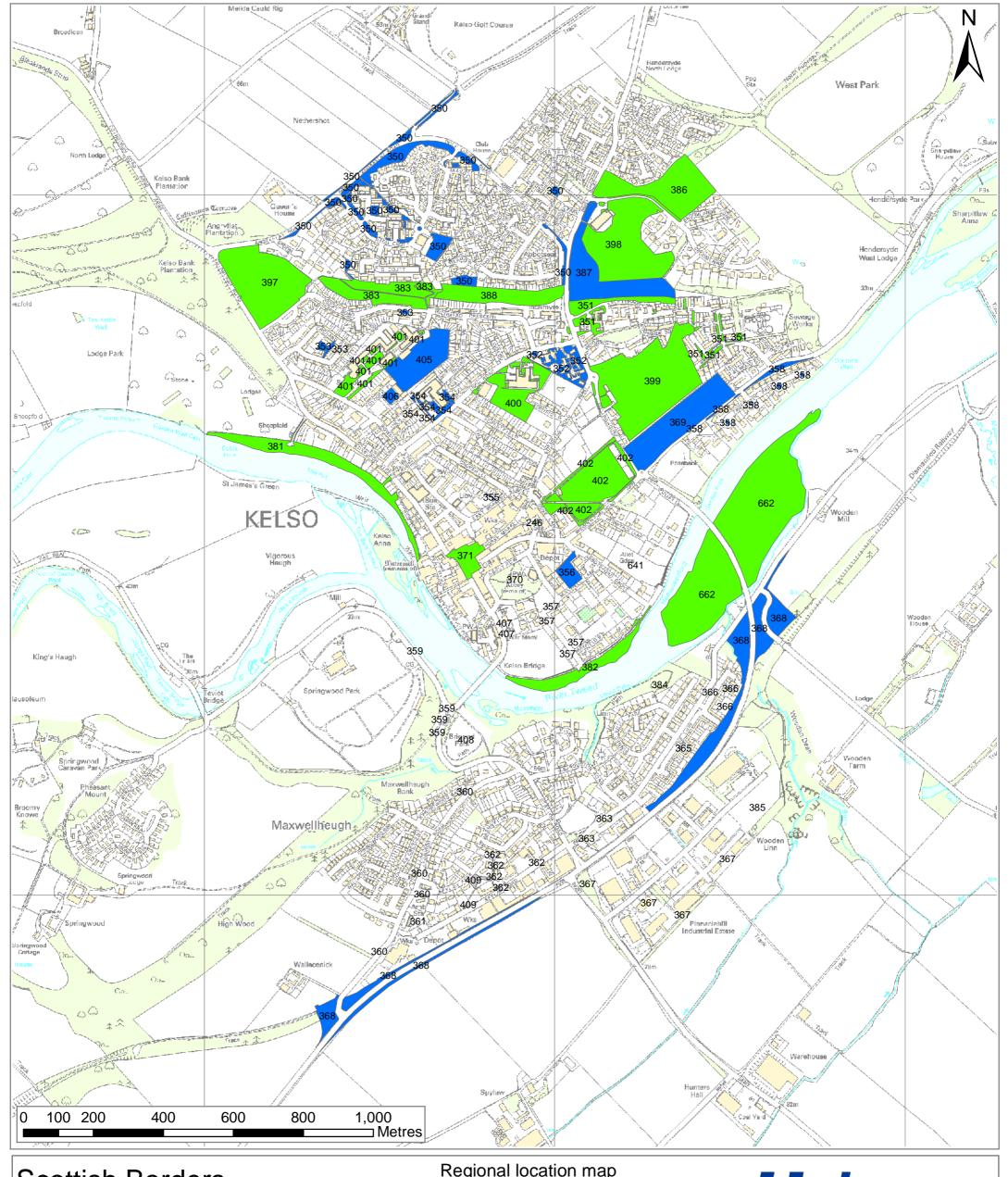
High Quality/High Value High Quality/Low Value Low Quality/High Value Low Quality/Low Value Not Scored

Regional location map





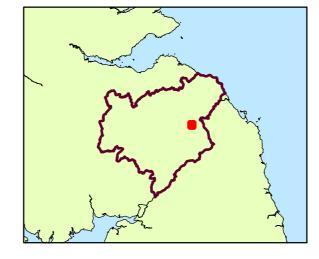




Scottish Borders Open Space Audit Kelso

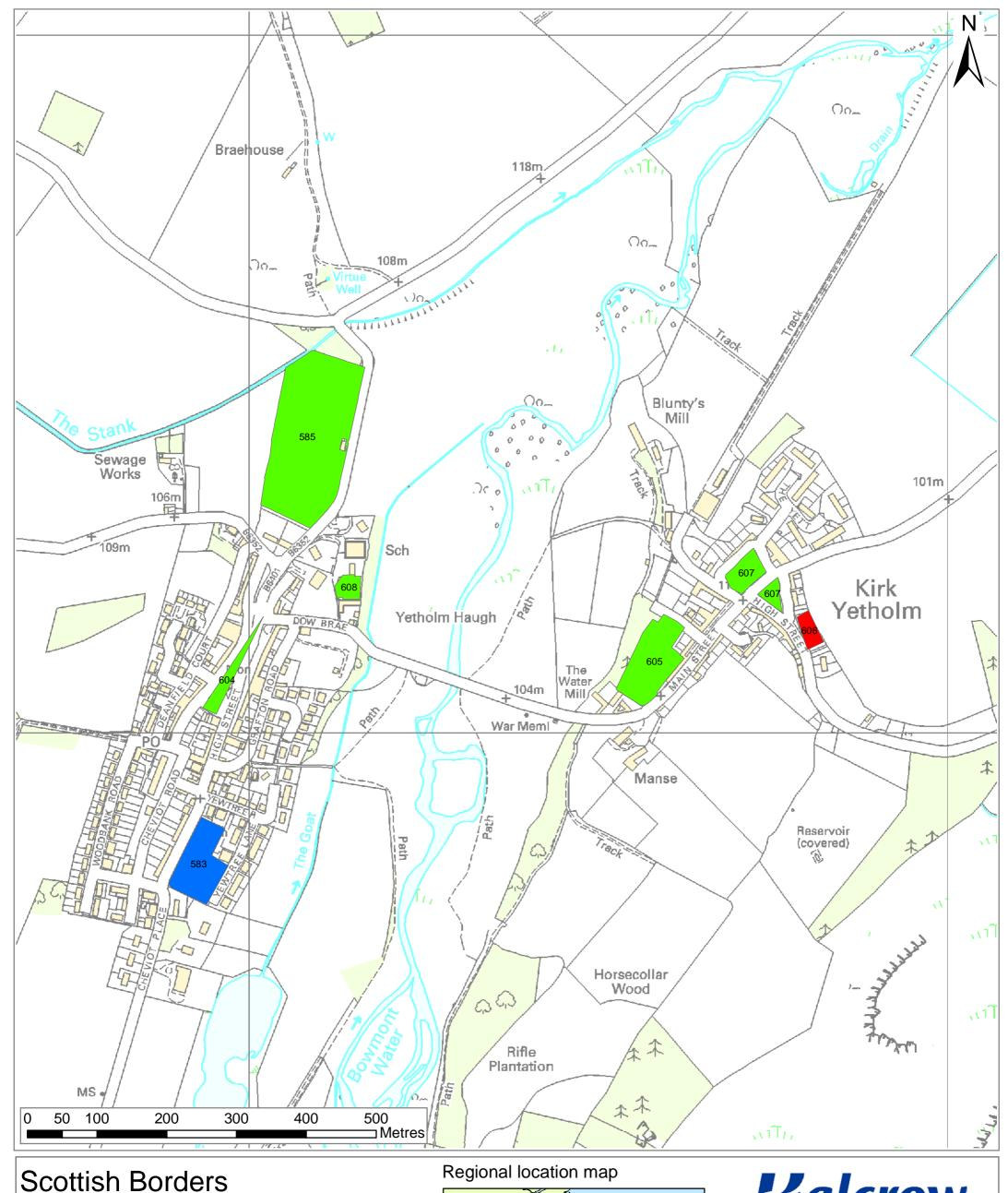
High Quality/High Value High Quality/Low Value Low Quality/High Value Low Quality/Low Value Not Scored

Regional location map





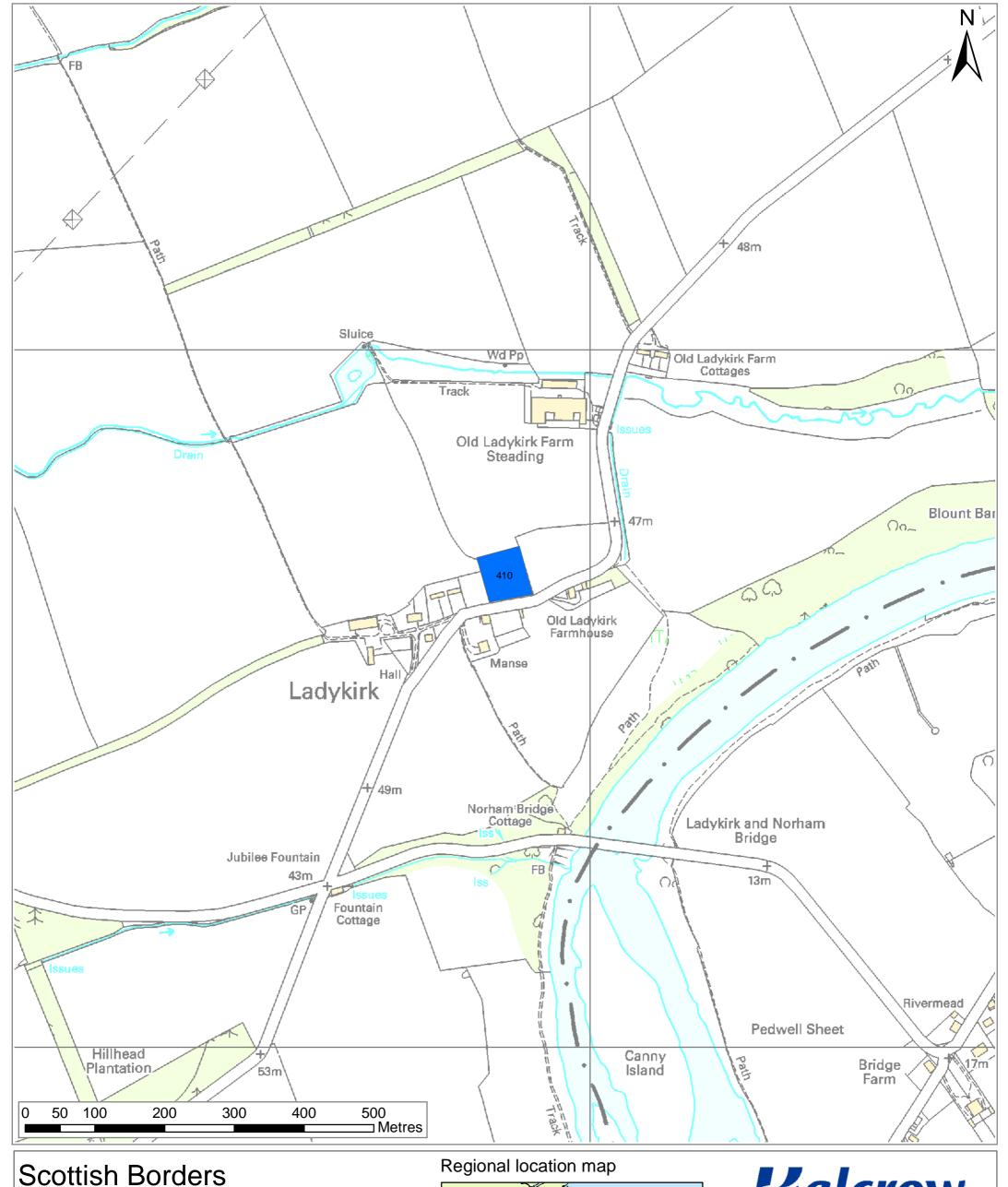




Open Space Audit Kirk Yetholm High Quality/High Value High Quality/Low Value Low Quality/High Value

Low Quality/Low Value Not Scored

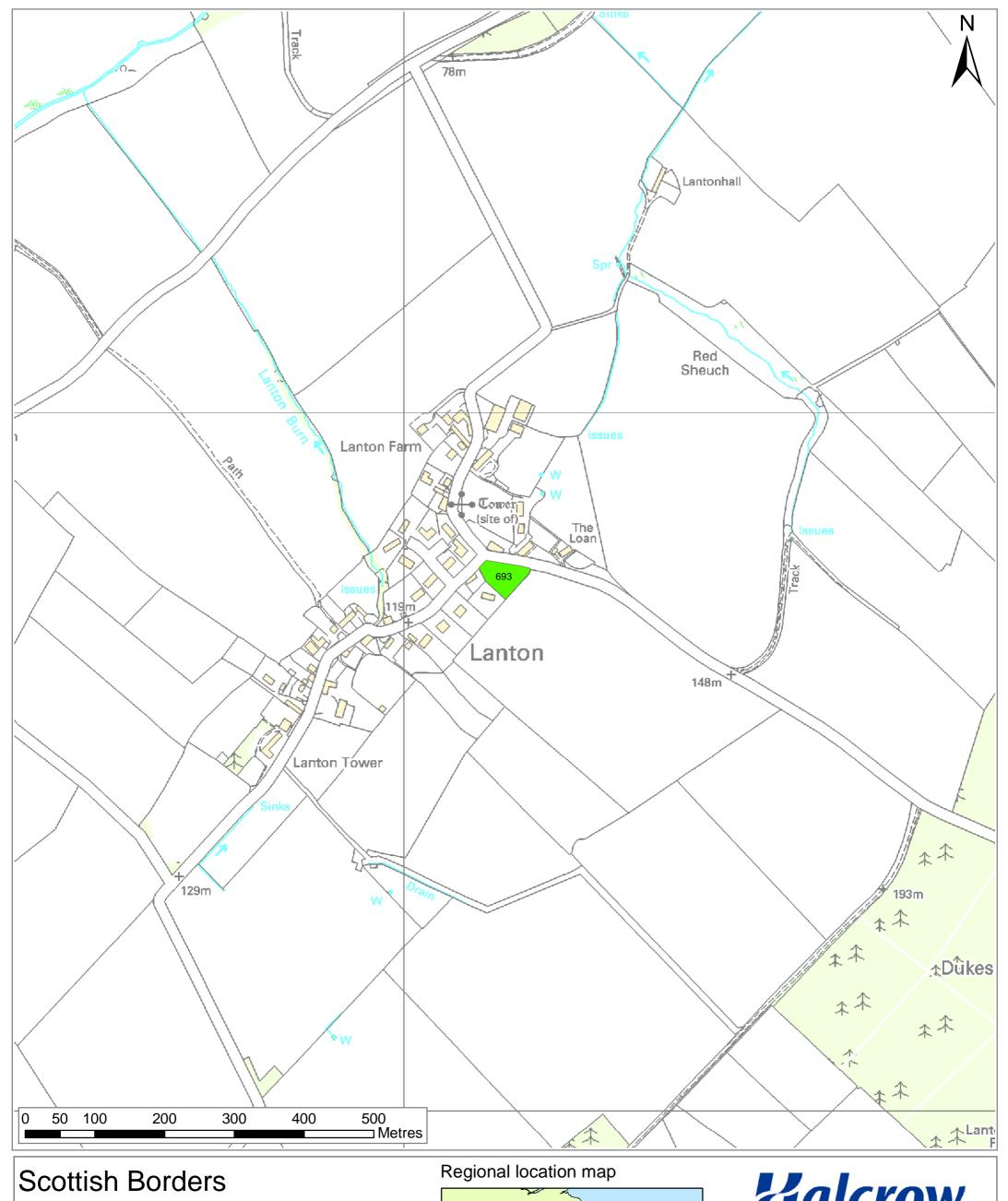










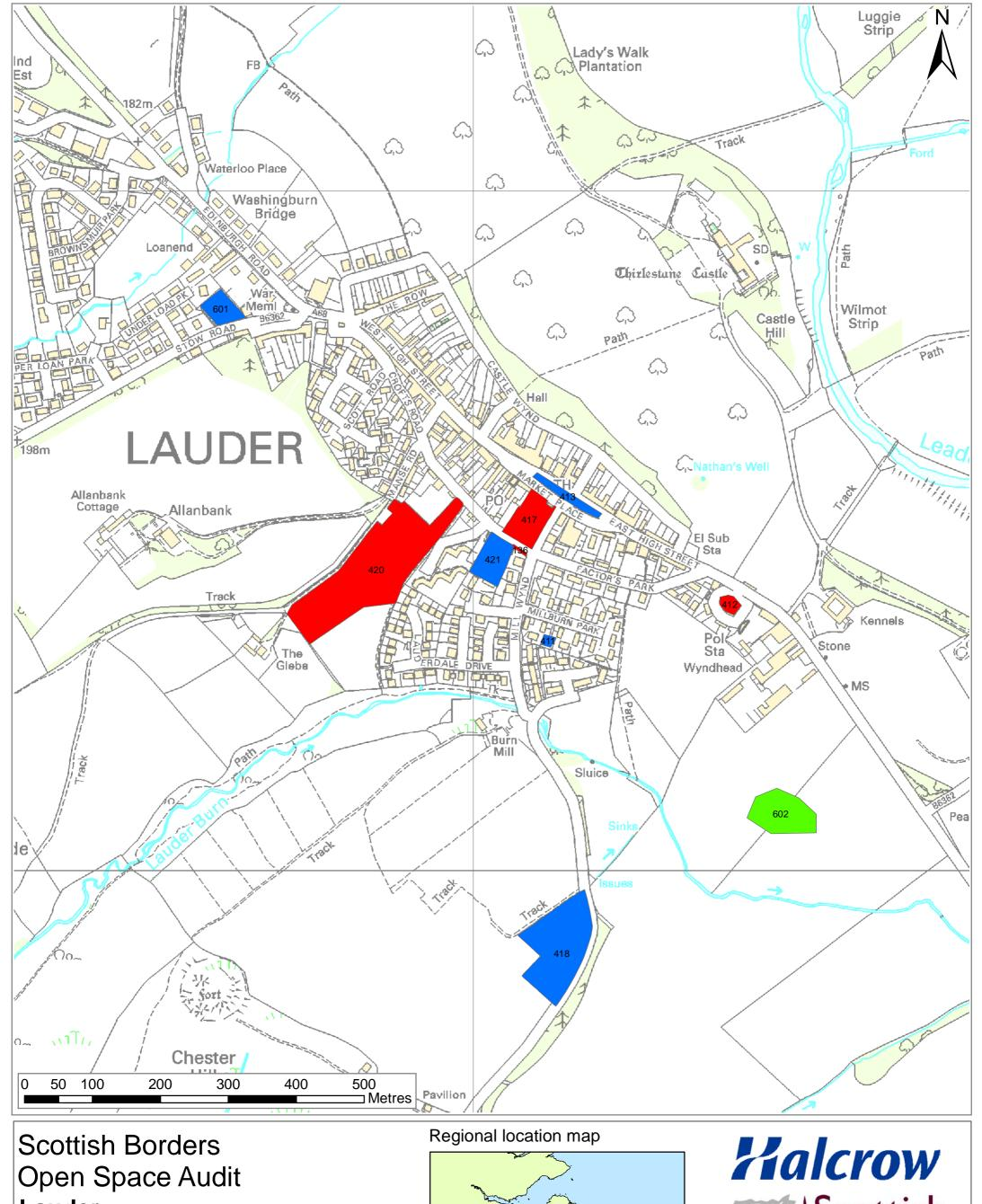


Open Space Audit Lanton High Quality/High Value High Quality/Low Value Low Quality/High Value

Low Quality/Low Value Not Scored



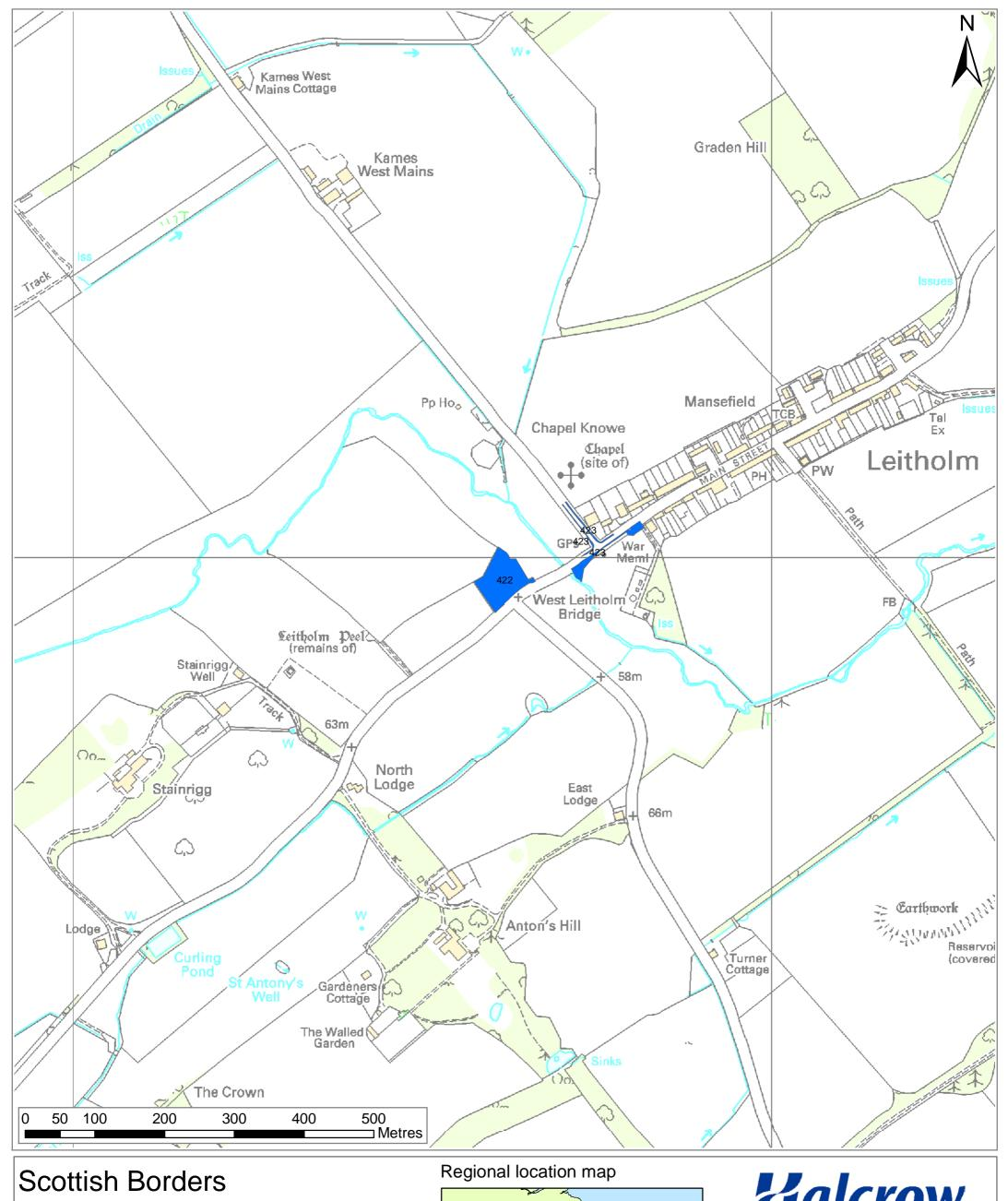






Regional location map

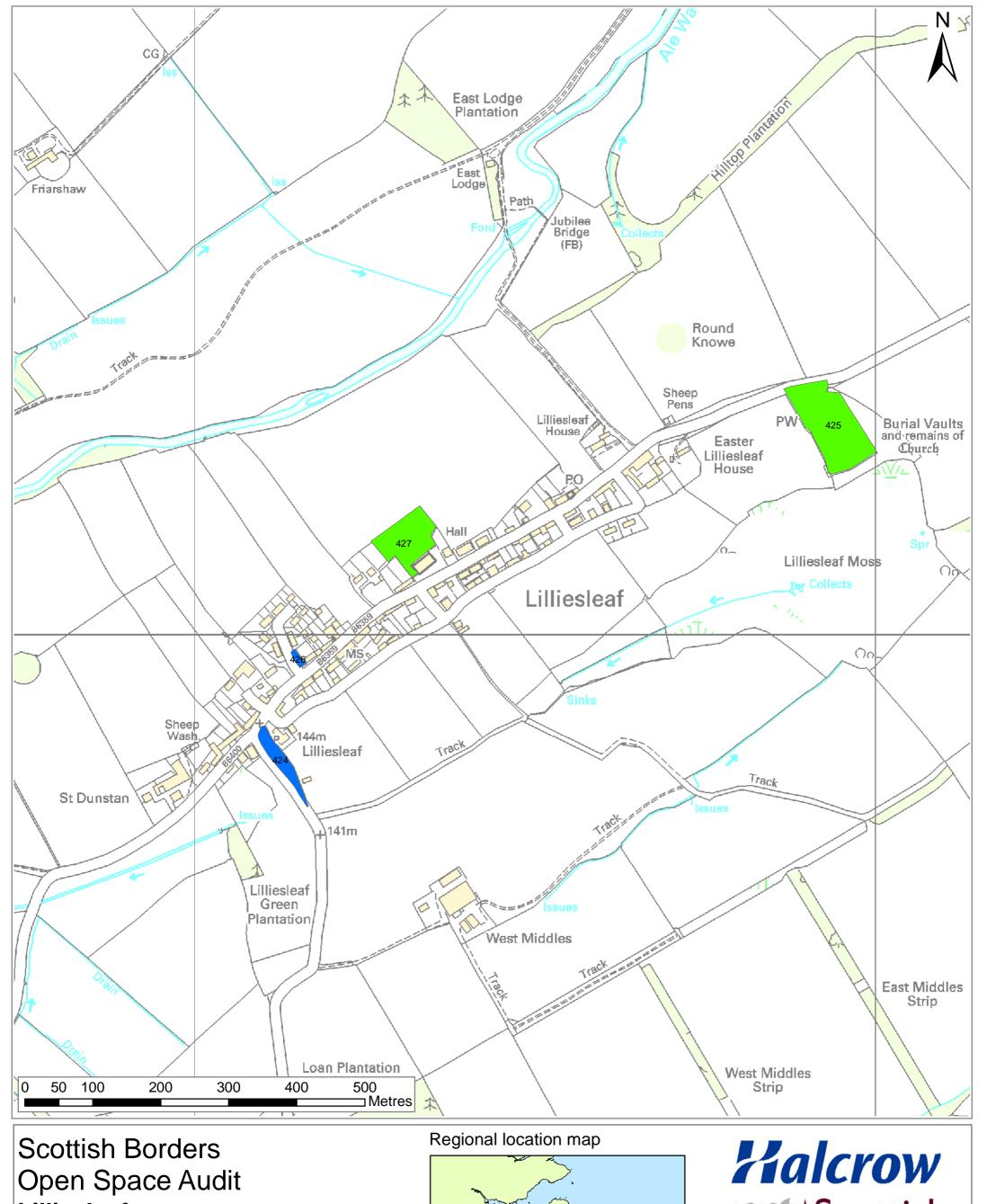




Open Space Audit Leitholm High Quality/High Value High Quality/Low Value Low Quality/High Value Low Quality/Low Value Not Scored

En and a second second

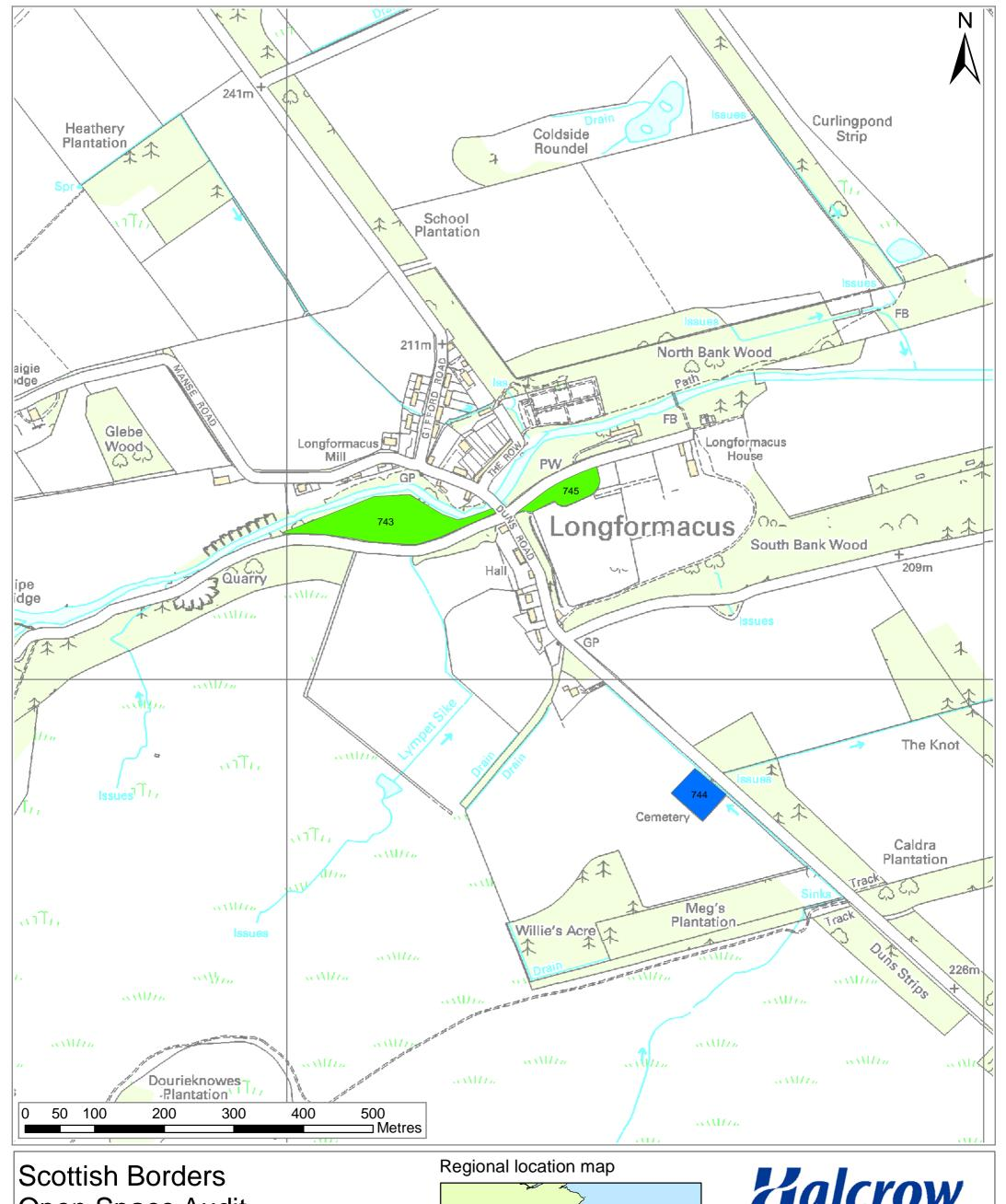









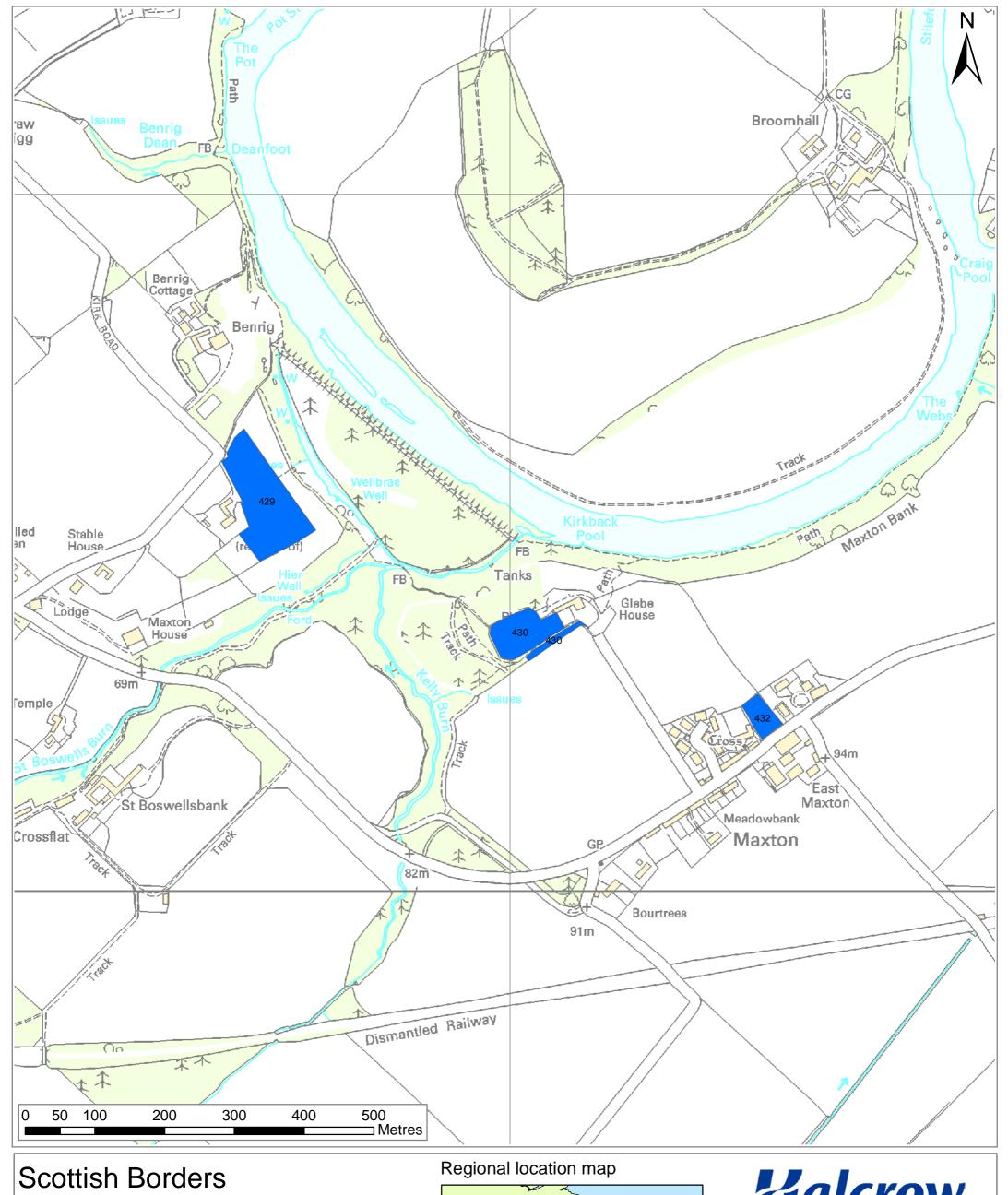








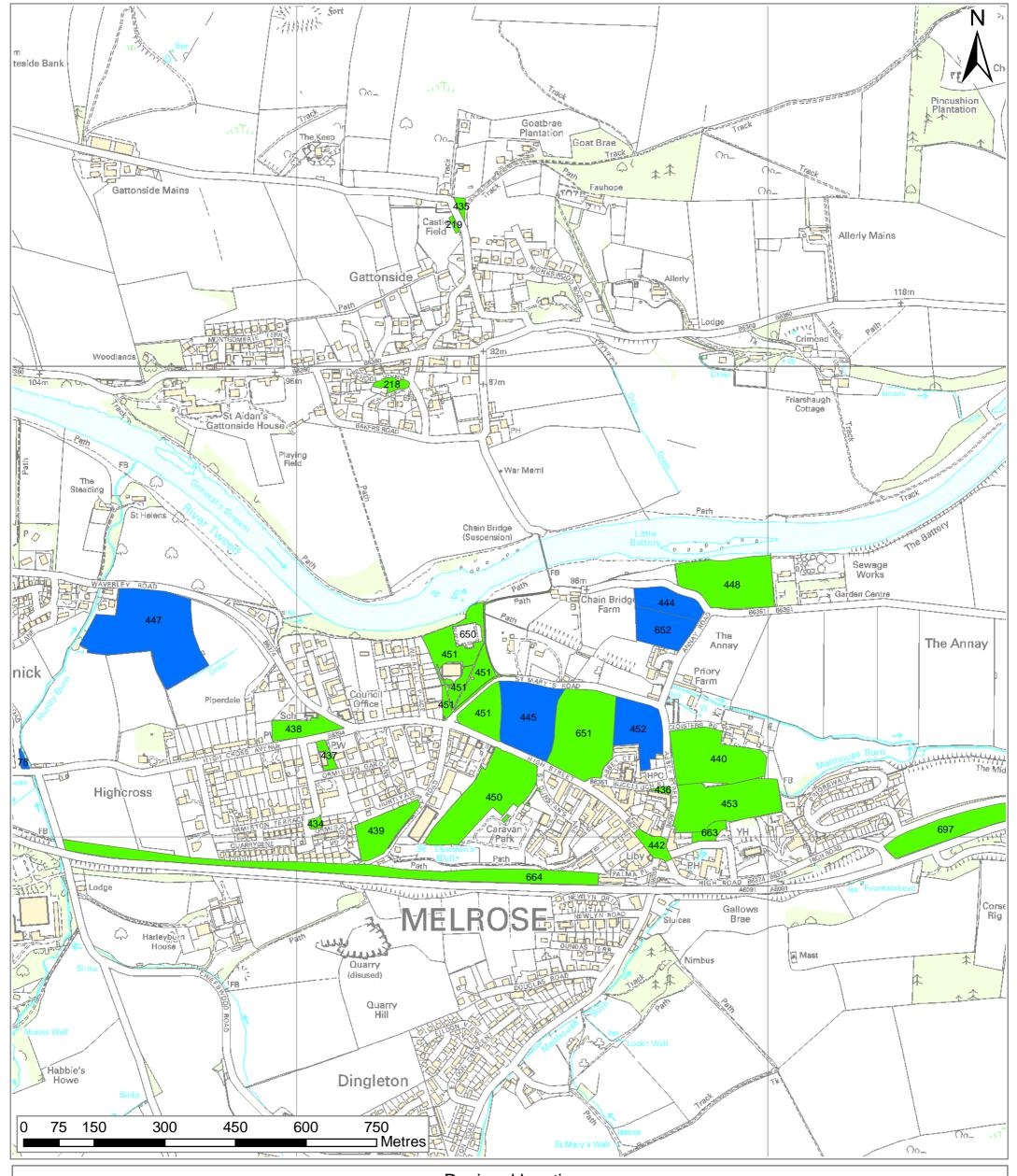




Open Space Audit Maxton High Quality/High Value High Quality/Low Value Low Quality/High Value Low Quality/Low Value Not Scored







Scottish Borders Open Space Audit

Melrose

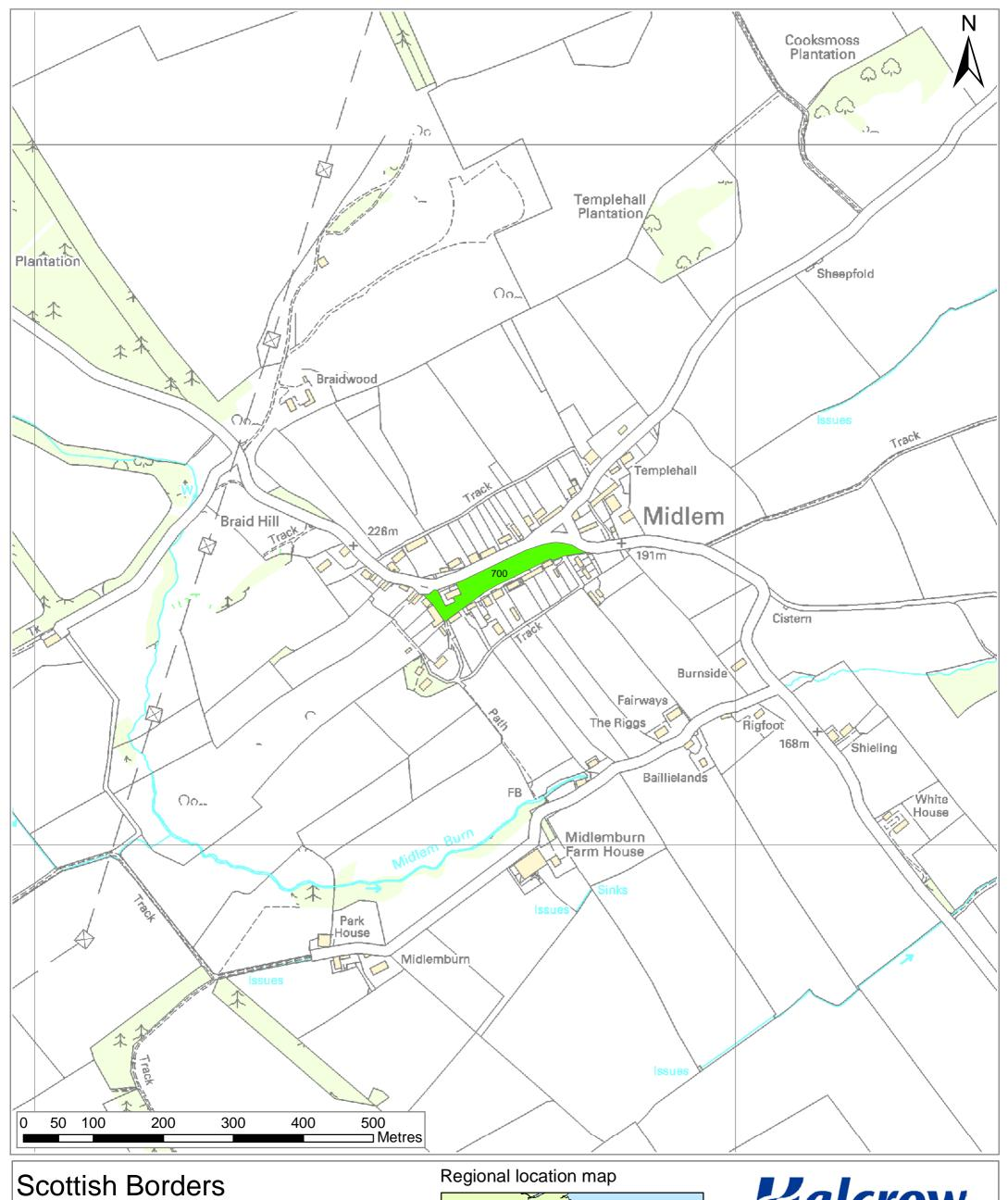
High Quality/High Value
High Quality/Low Value
Low Quality/High Value
Low Quality/Low Value
Not Scored

Regional location map









Open Space Audit

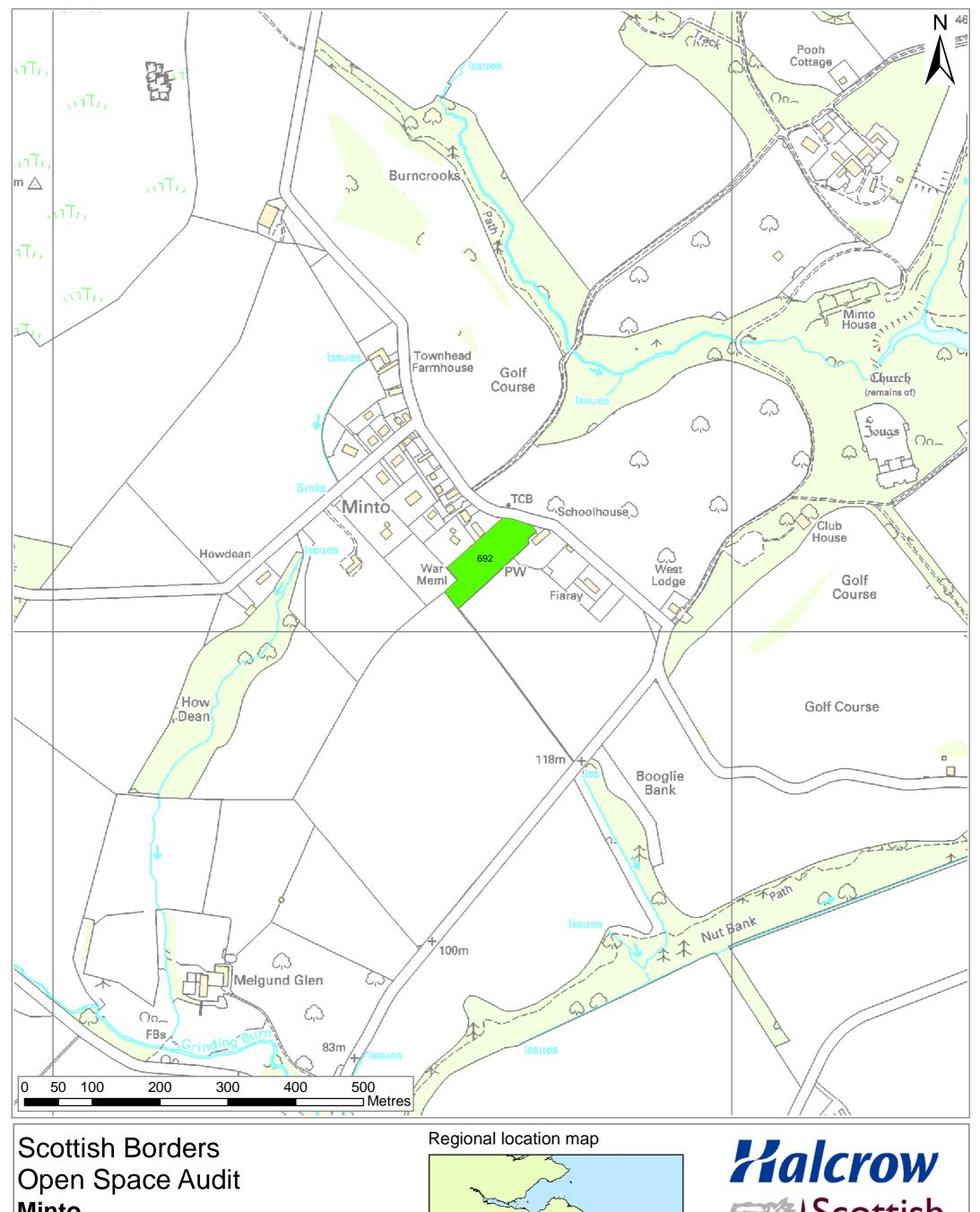
Midlem

High Quality/High Value High Quality/Low Value Low Quality/High Value Low Quality/Low Value Not Scored





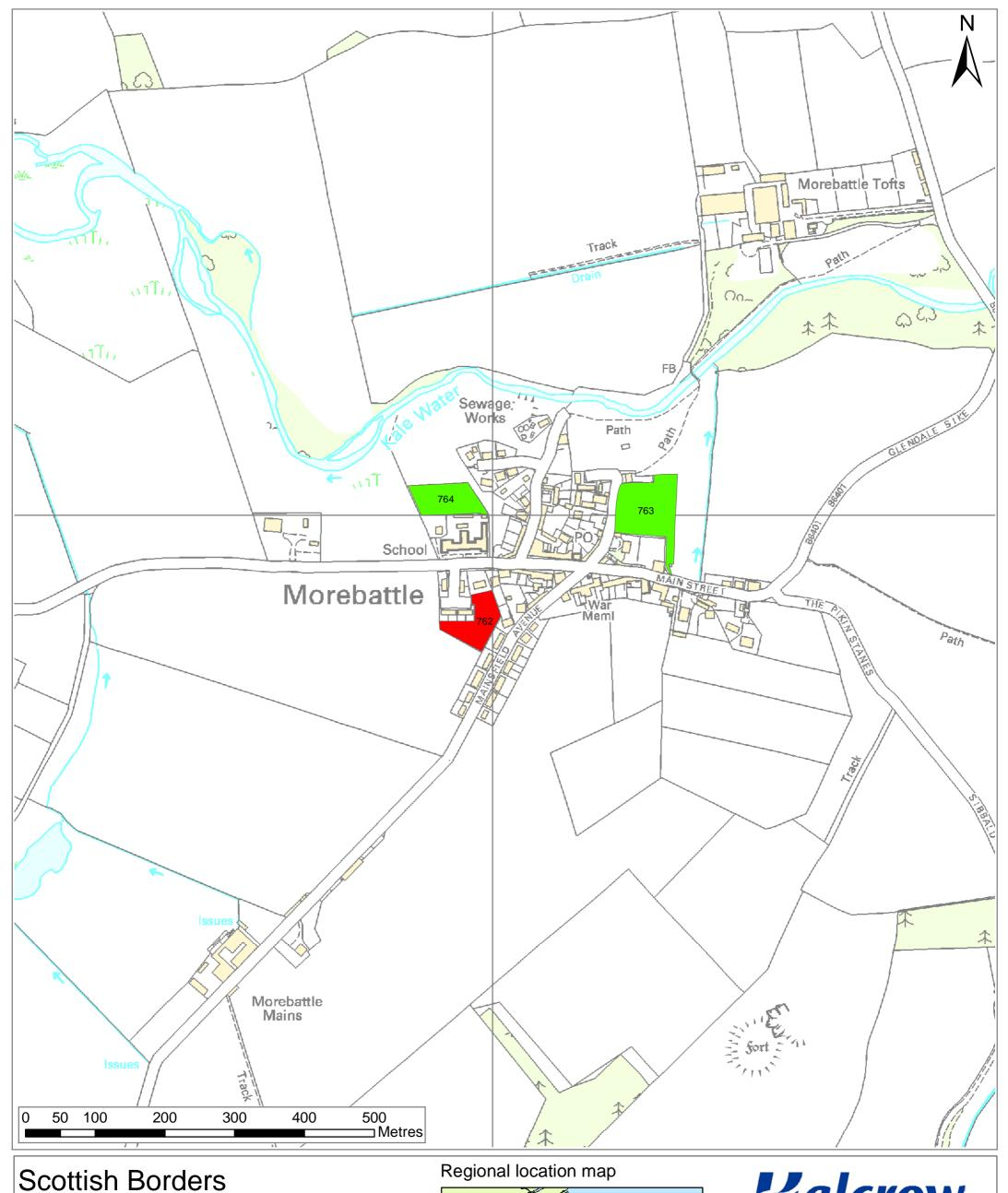




Open Space Auc Minto High Quality/High Value High Quality/Low Value Low Quality/High Value Low Quality/Low Value Not Scored









The second of th

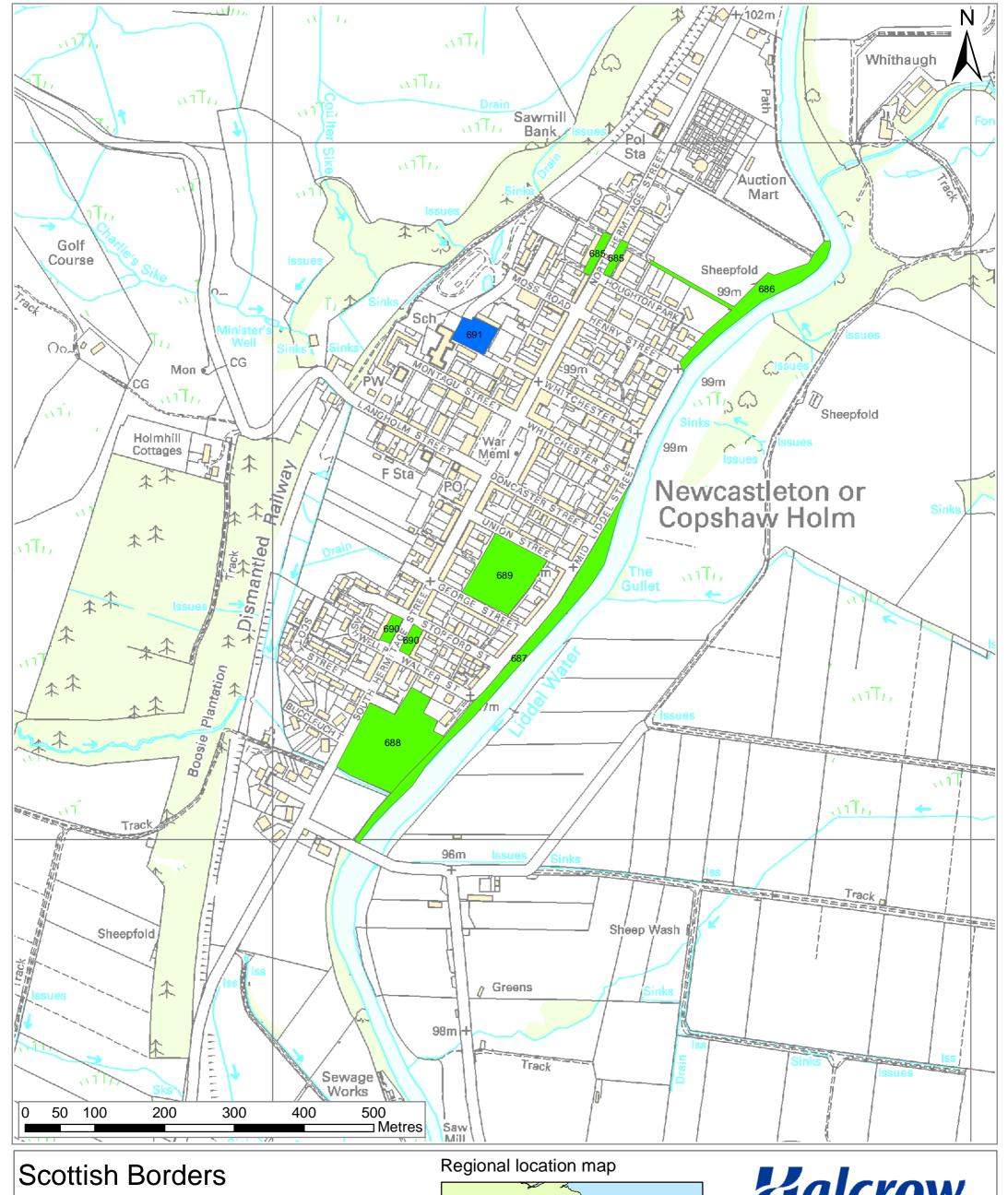






En and a second second



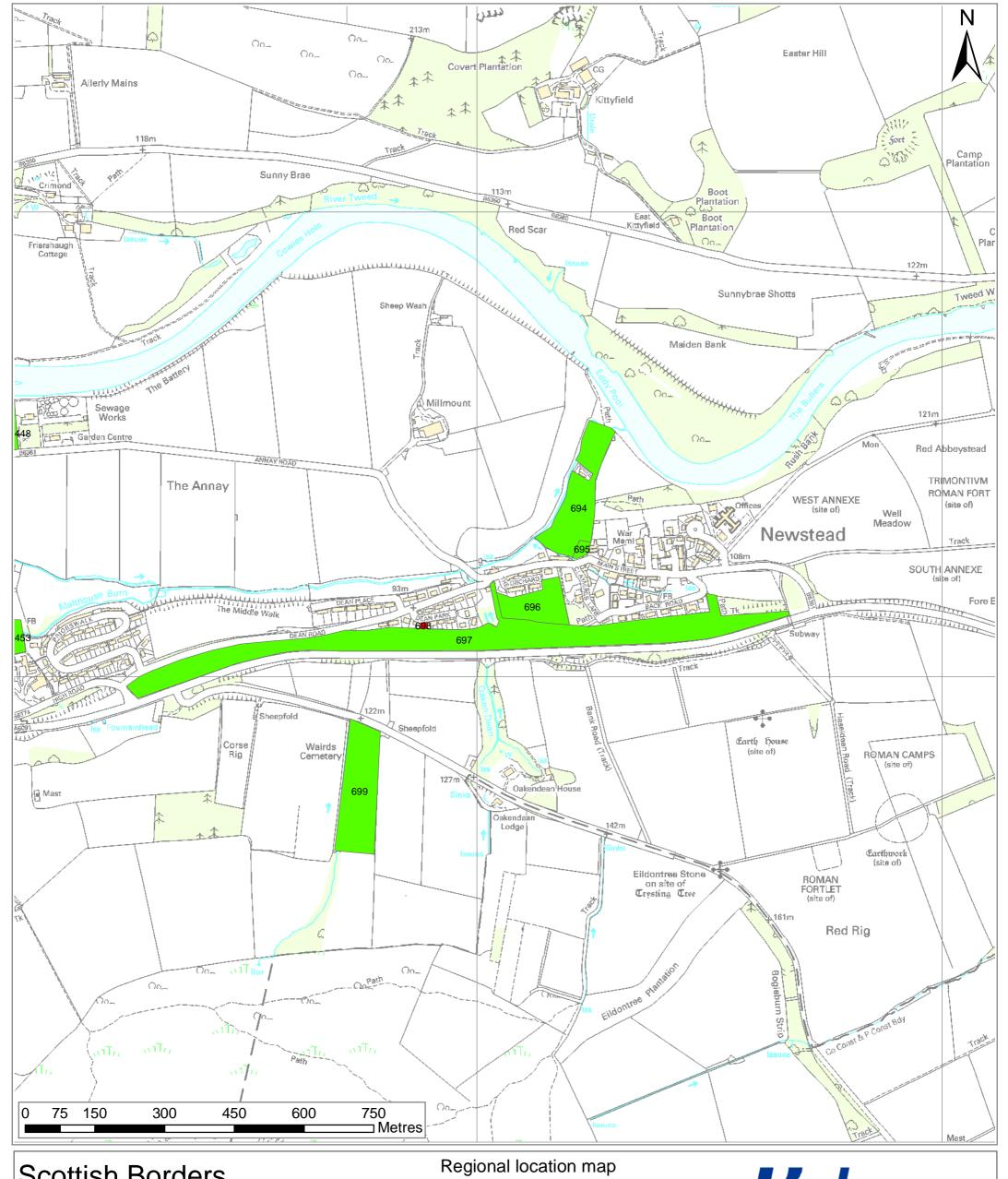


Open Space Audit Newcastleton High Quality/High Value High Quality/Low Value Low Quality/High Value Low Quality/Low Value

Not Scored

Example 1





Scottish Borders Open Space Audit Newstead

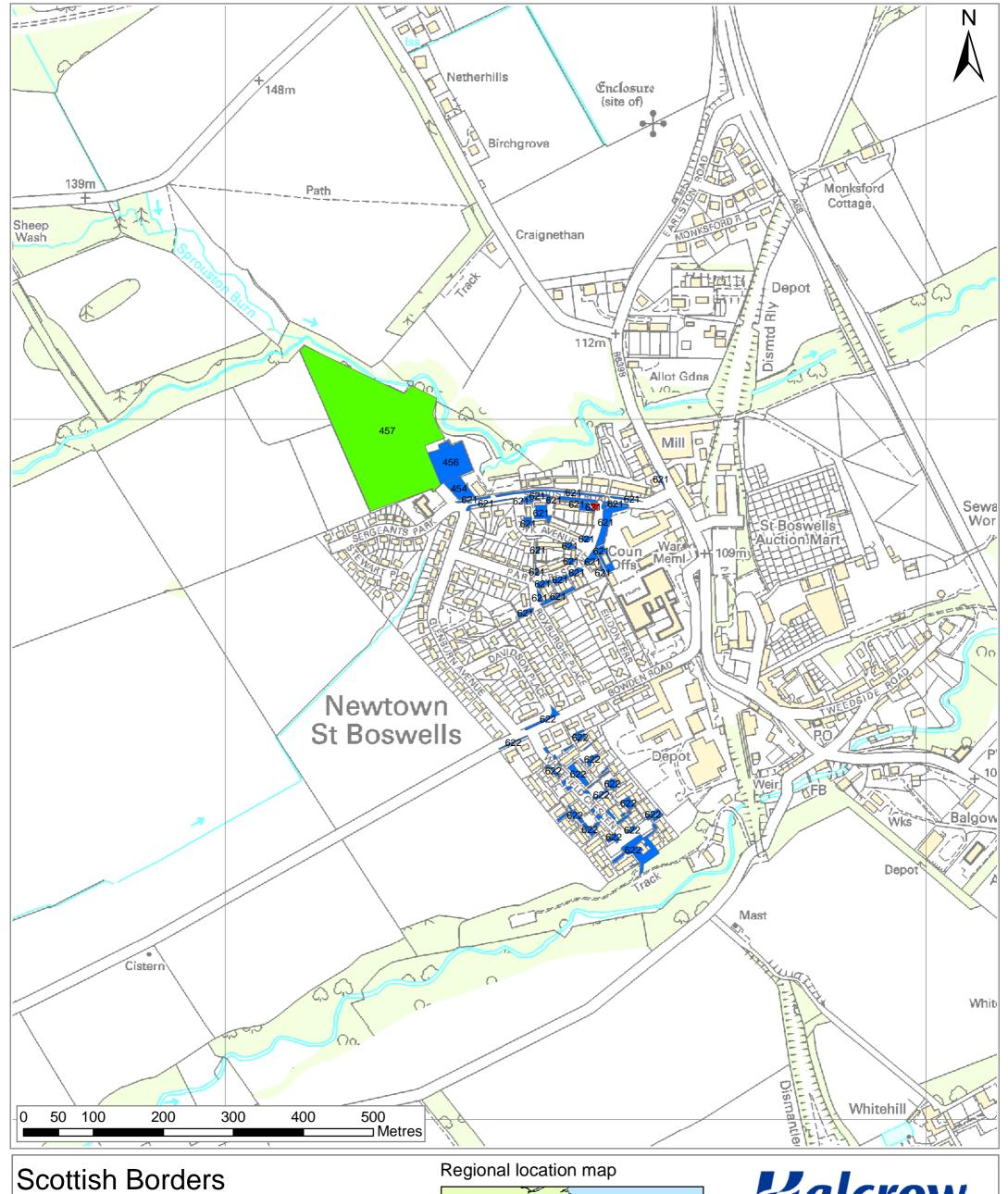
High Quality/High Value High Quality/Low Value Low Quality/High Value Low Quality/Low Value

Not Scored





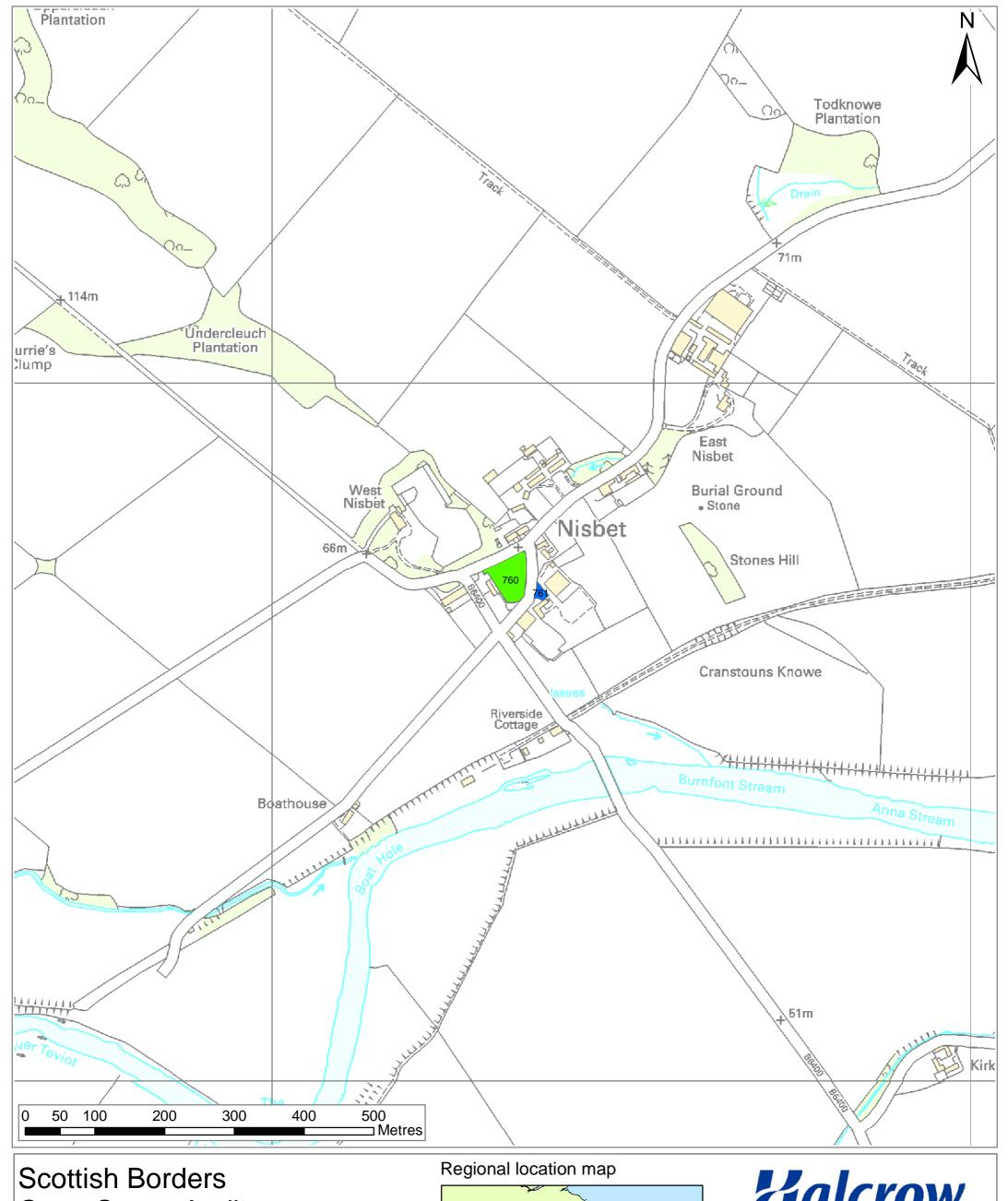












Open Space Audit

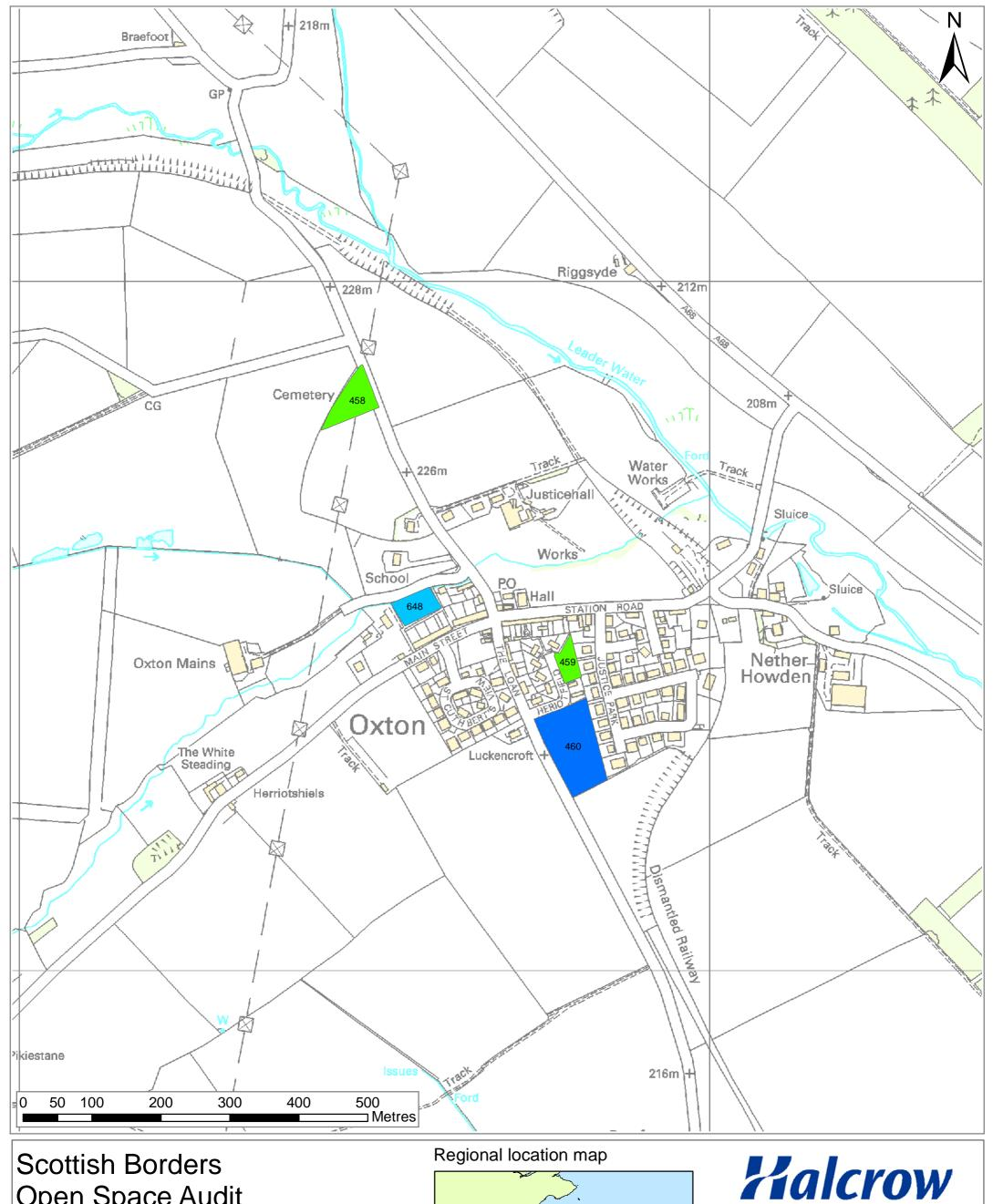
Nisbet

High Quality/High Value High Quality/Low Value Low Quality/High Value Low Quality/Low Value Not Scored



Halcrow





Open Space Audit Oxton

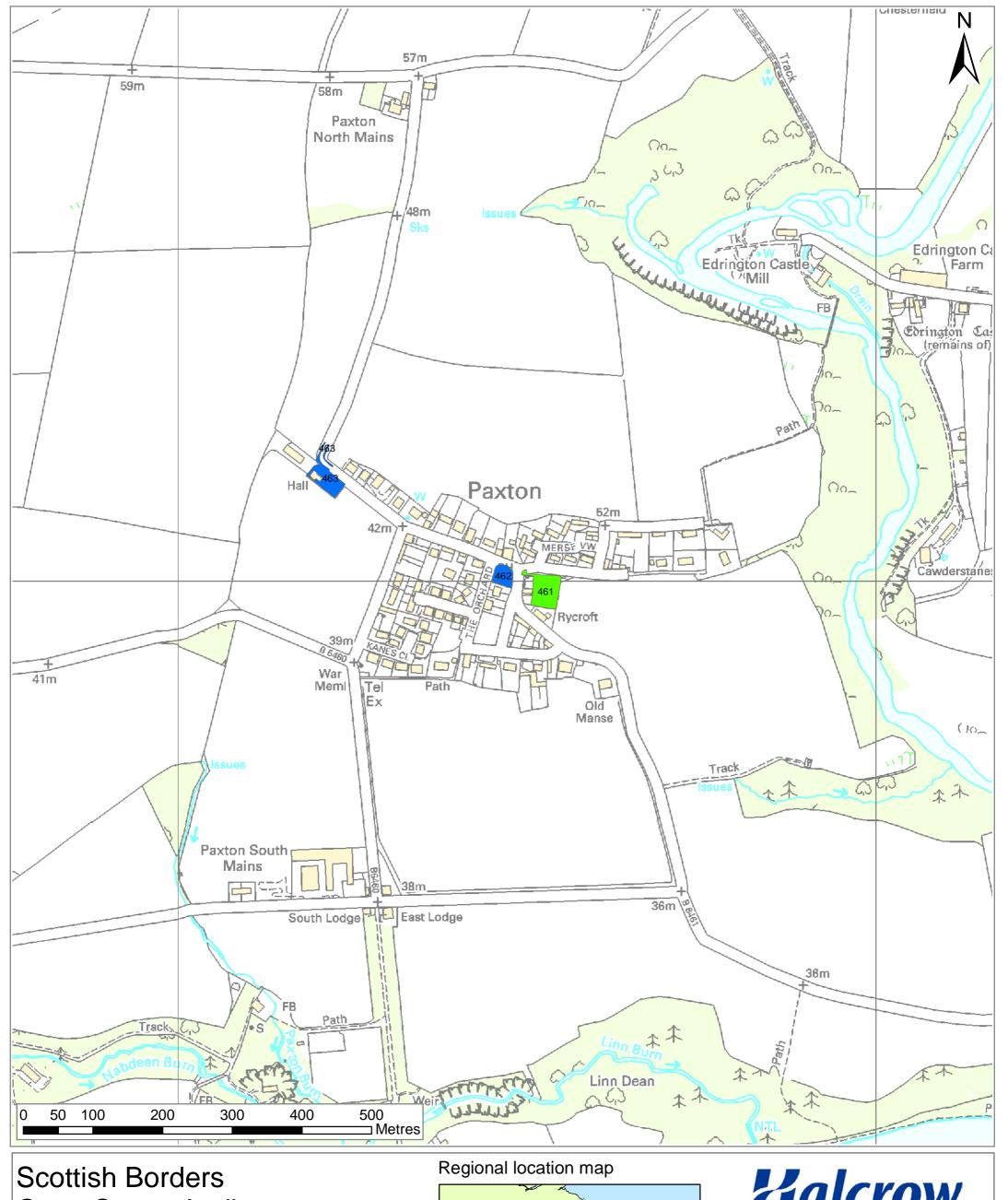
High Quality/High Value High Quality/Low Value Low Quality/High Value

Low Quality/Low Value

Not Scored







Open Space Audit

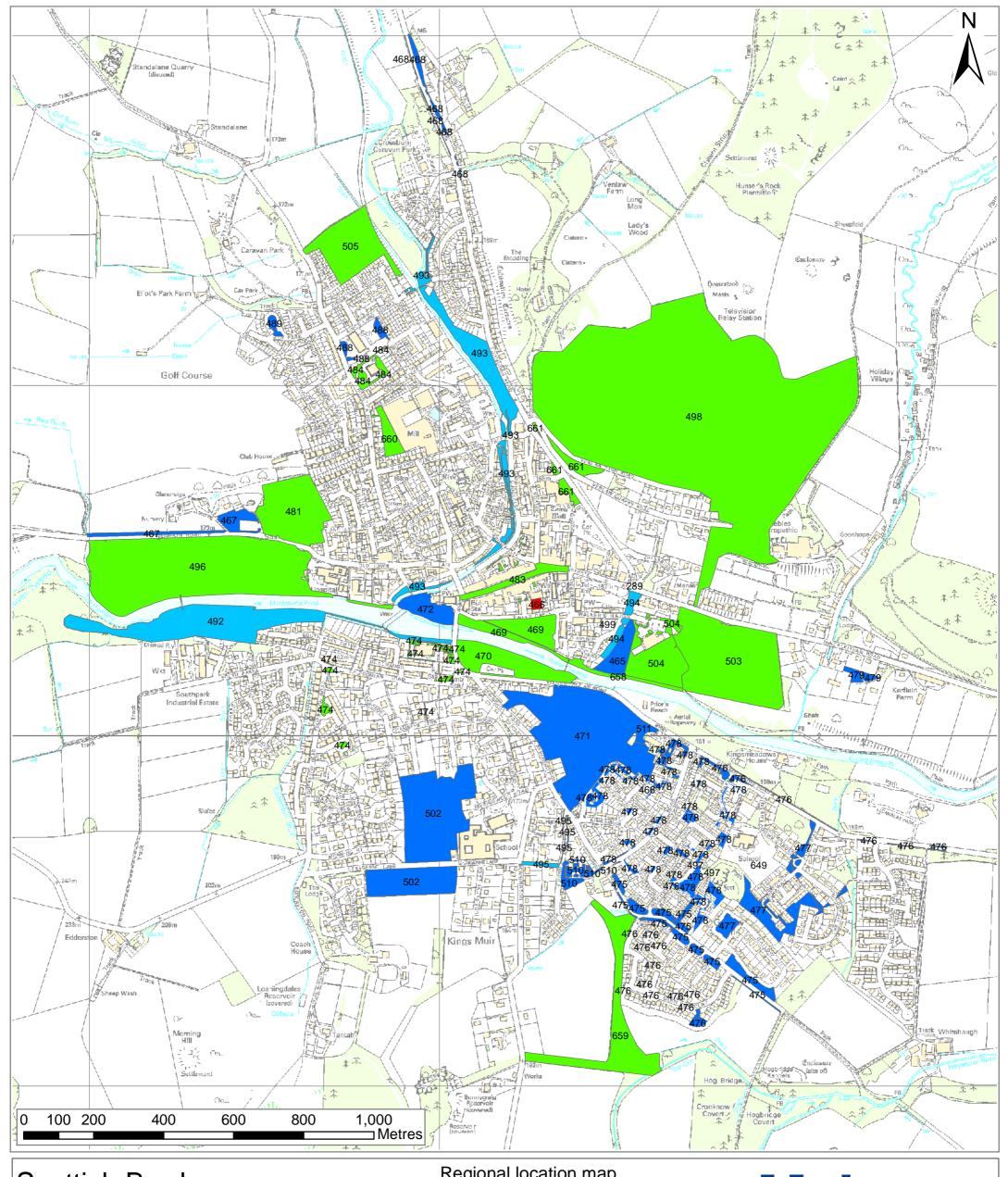
Paxton

High Quality/High Value High Quality/Low Value Low Quality/High Value Low Quality/Low Value Not Scored



Halcrow





Scottish Borders Open Space Audit

Peebles

High Quality/High Value High Quality/Low Value Low Quality/High Value Low Quality/Low Value Not Scored

Regional location map







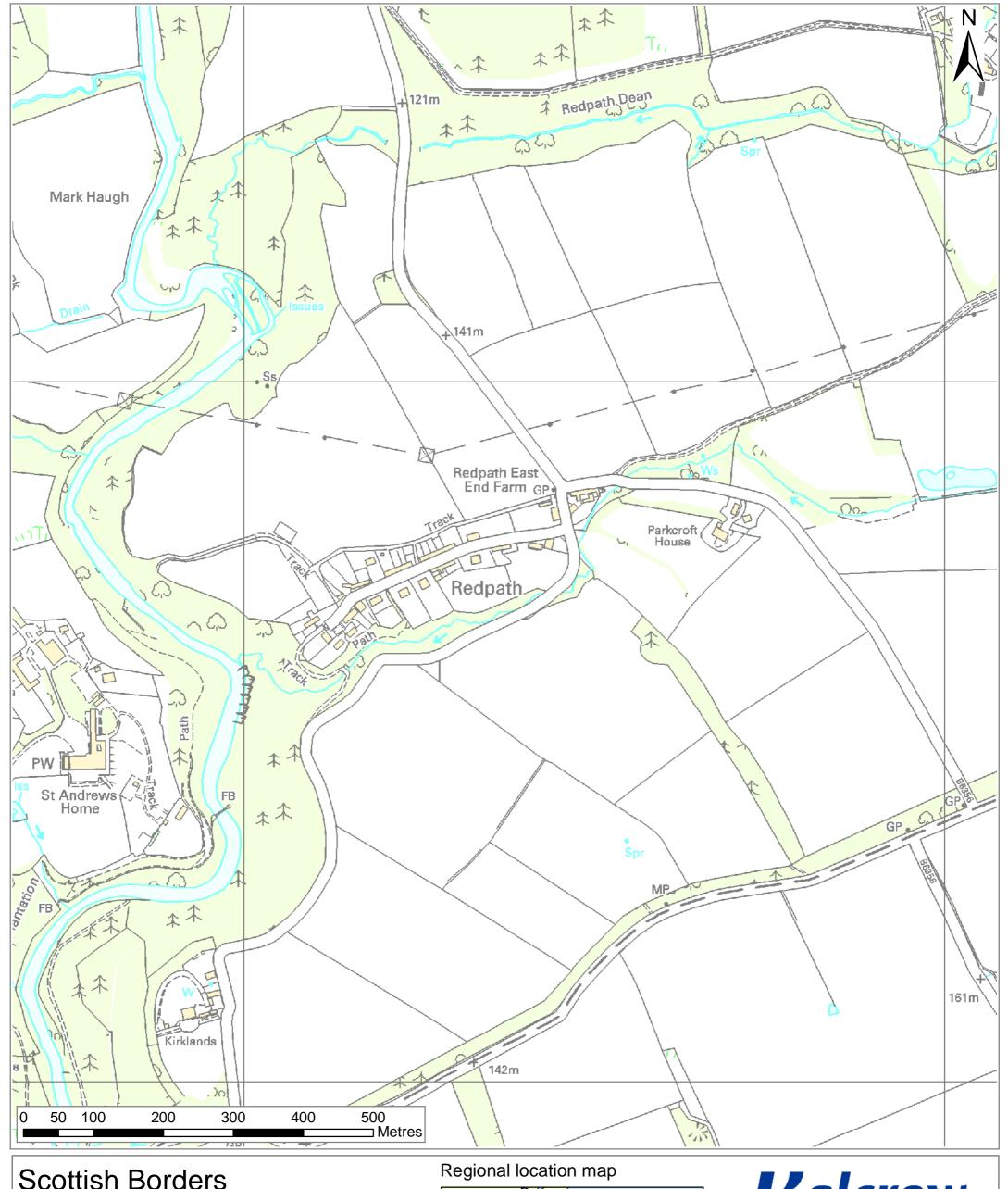


Open Space Audit Preston High Quality/High Value High Quality/Low Value Low Quality/High Value Low Quality/Low Value

Not Scored

En and a second an





Scottish Borders Open Space Audit Redpath High Quality/High Value

High Quality/High Value

High Quality/Low Value

Low Quality/High Value

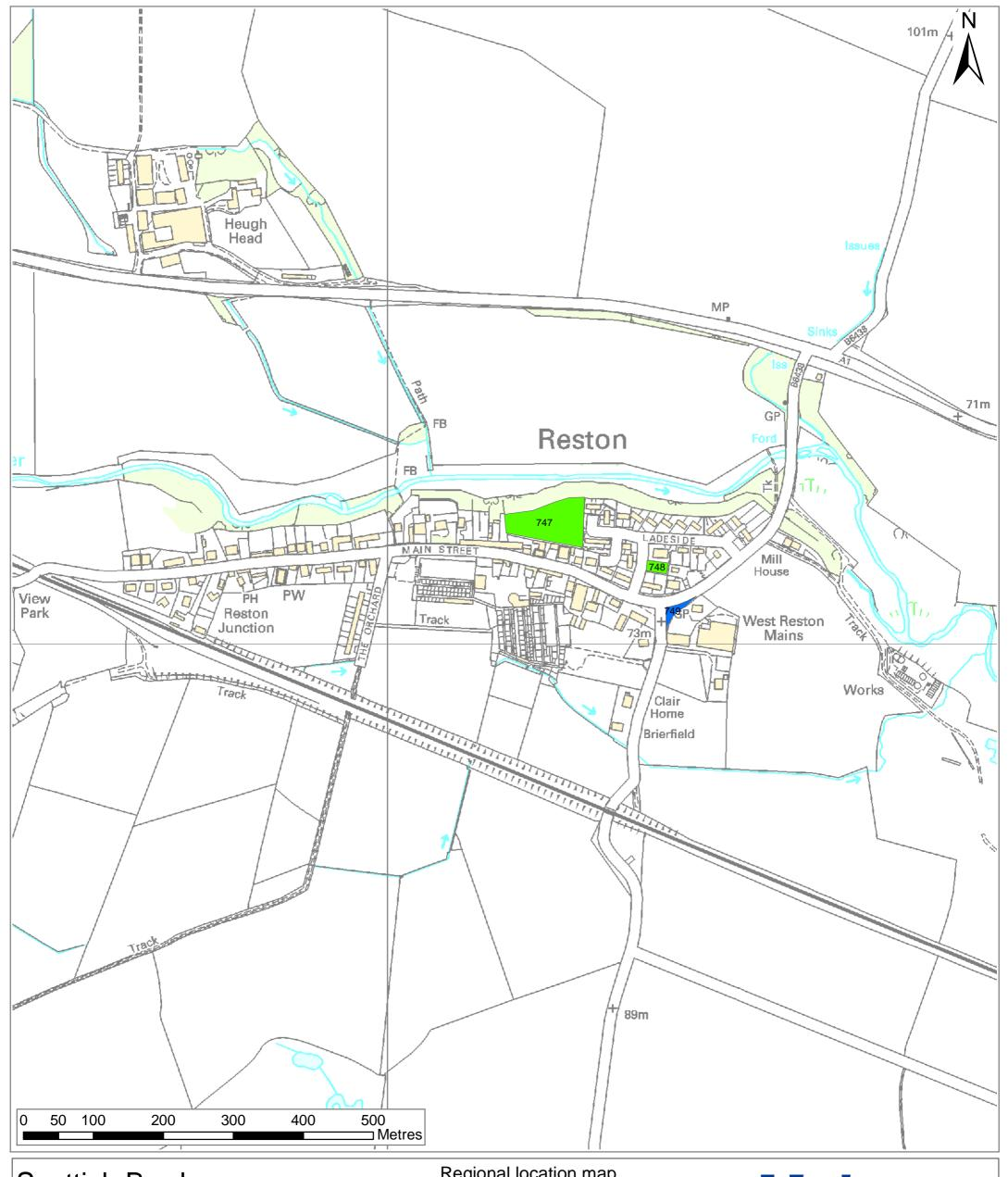
Low Quality/Low Value

Not Scored









Scottish Borders Open Space Audit Reston

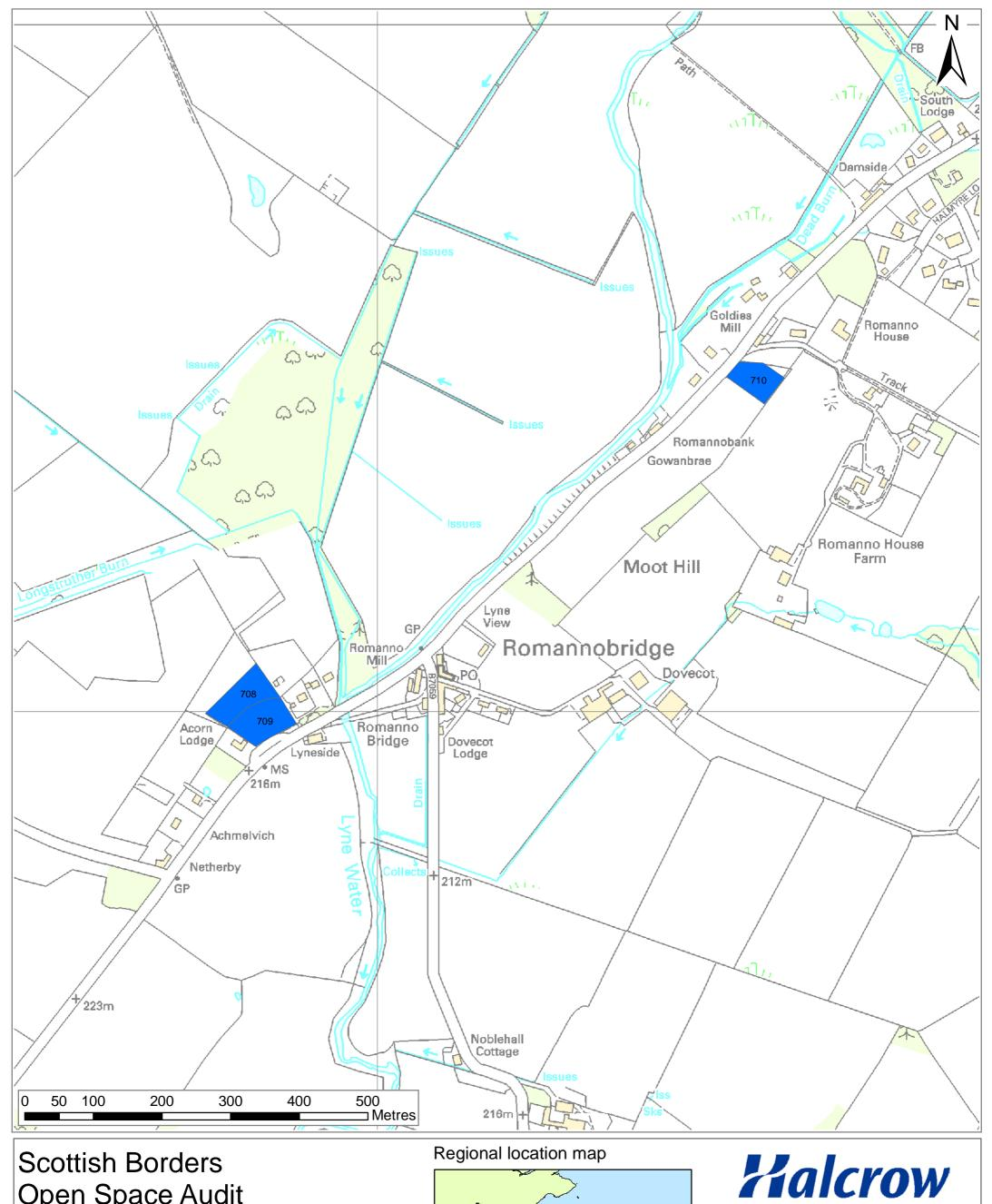
High Quality/High Value High Quality/Low Value Low Quality/High Value Low Quality/Low Value Not Scored

Regional location map





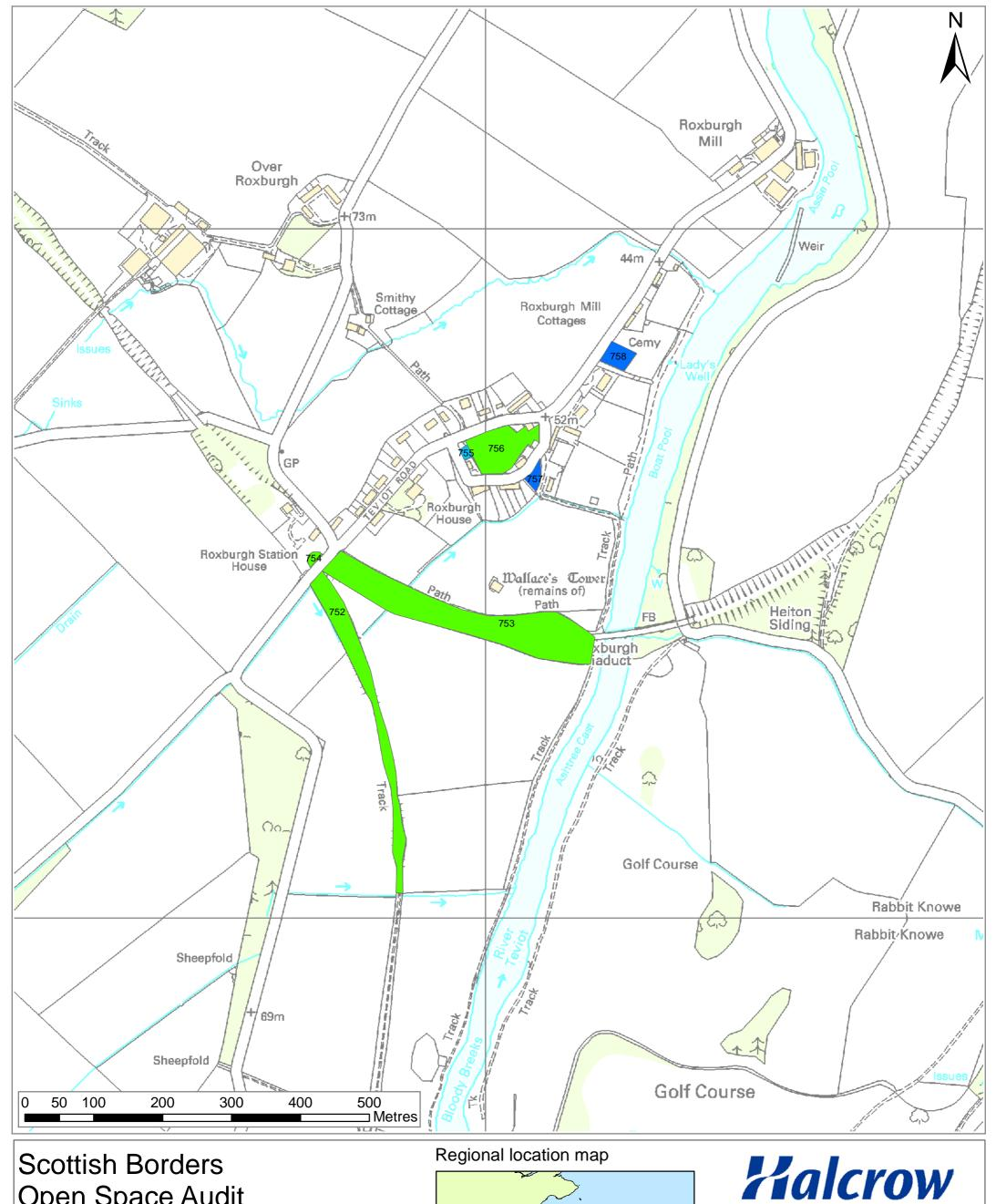






Service of the servic

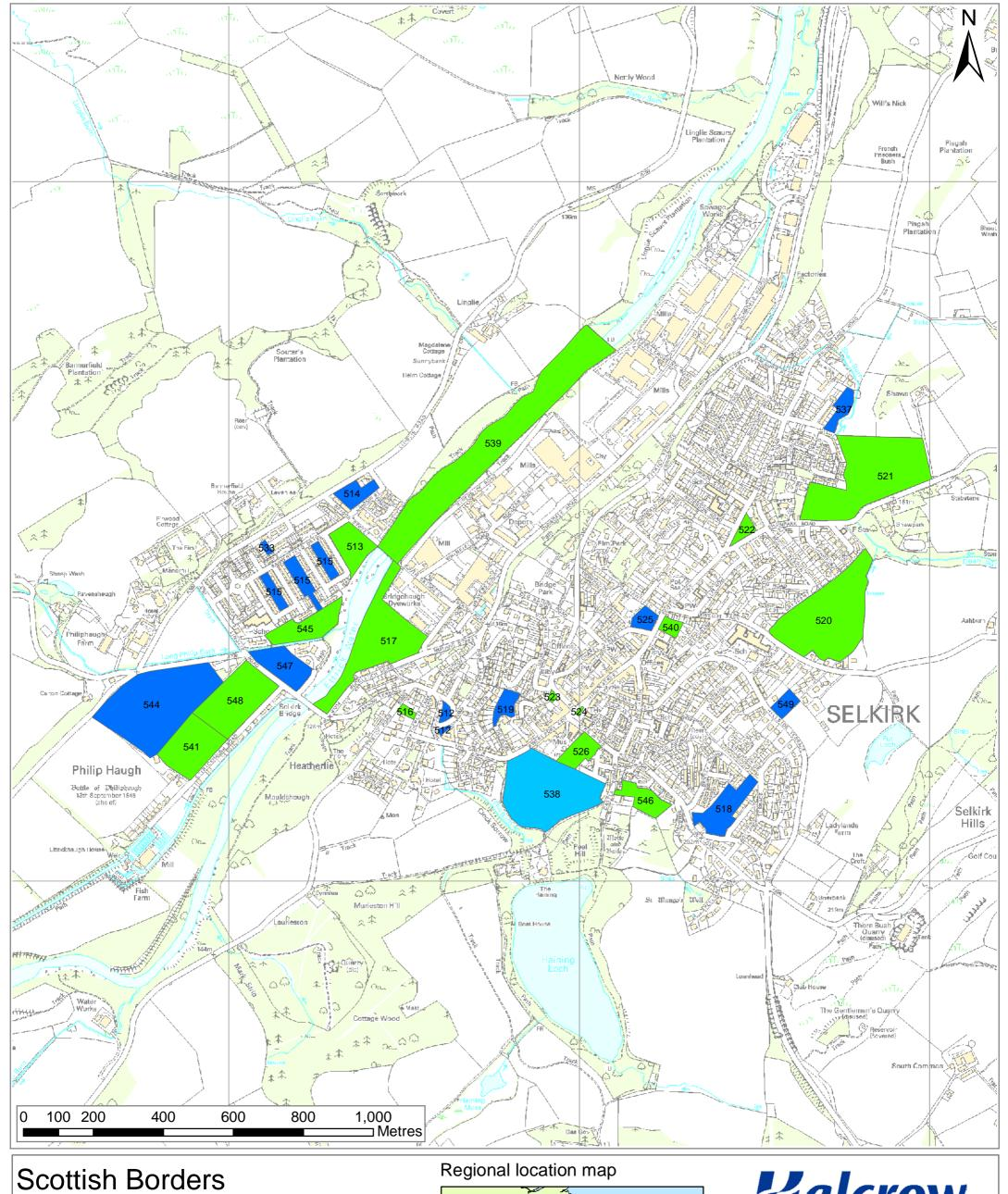




Open Space Audit Roxburgh High Quality/High Value High Quality/Low Value Low Quality/High Value

Low Quality/Low Value Not Scored





Scottish Borders Open Space Audit Selkirk

High Quality/High Value
High Quality/Low Value
Low Quality/High Value

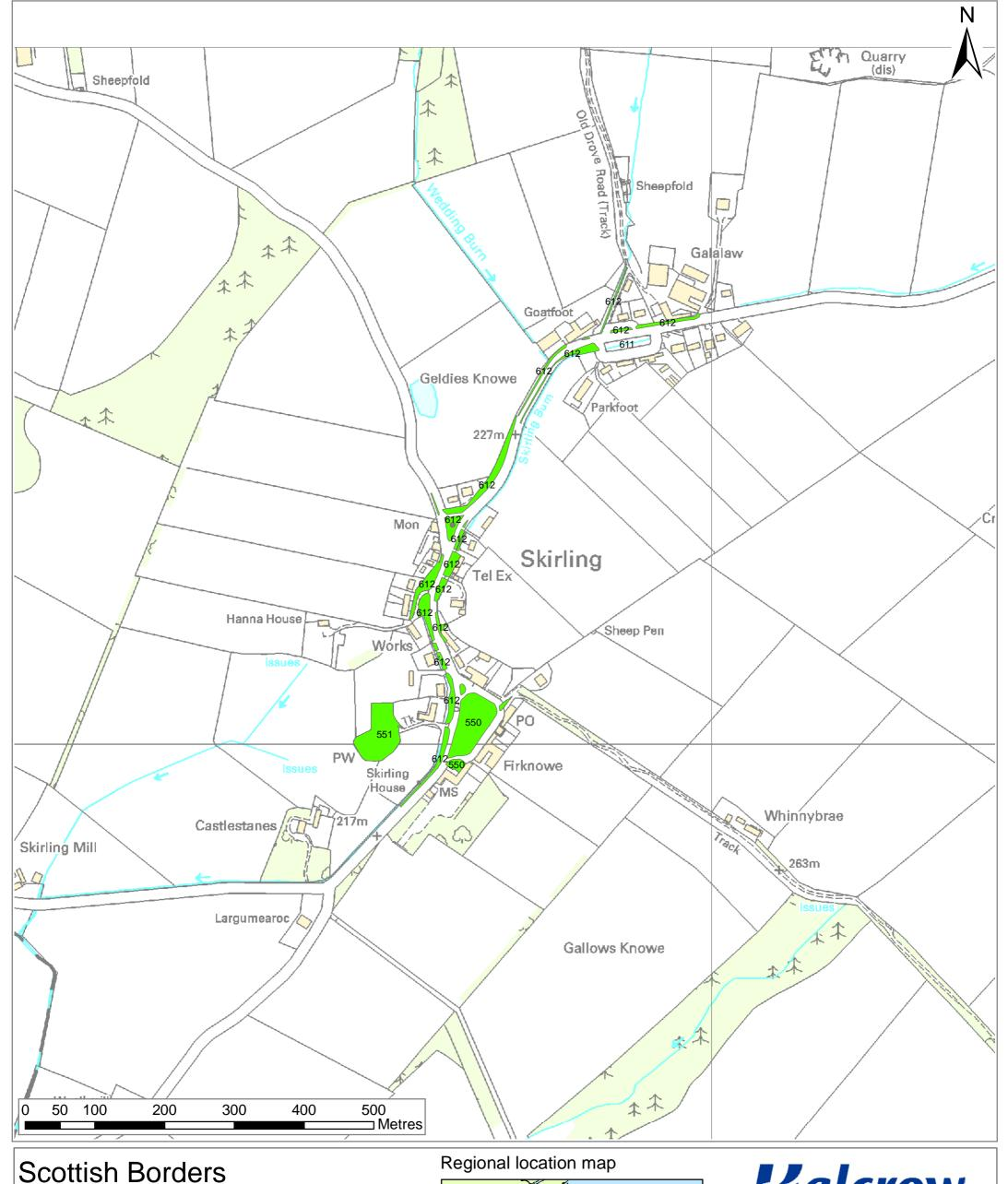
Low Quality/Low Value

Not Scored









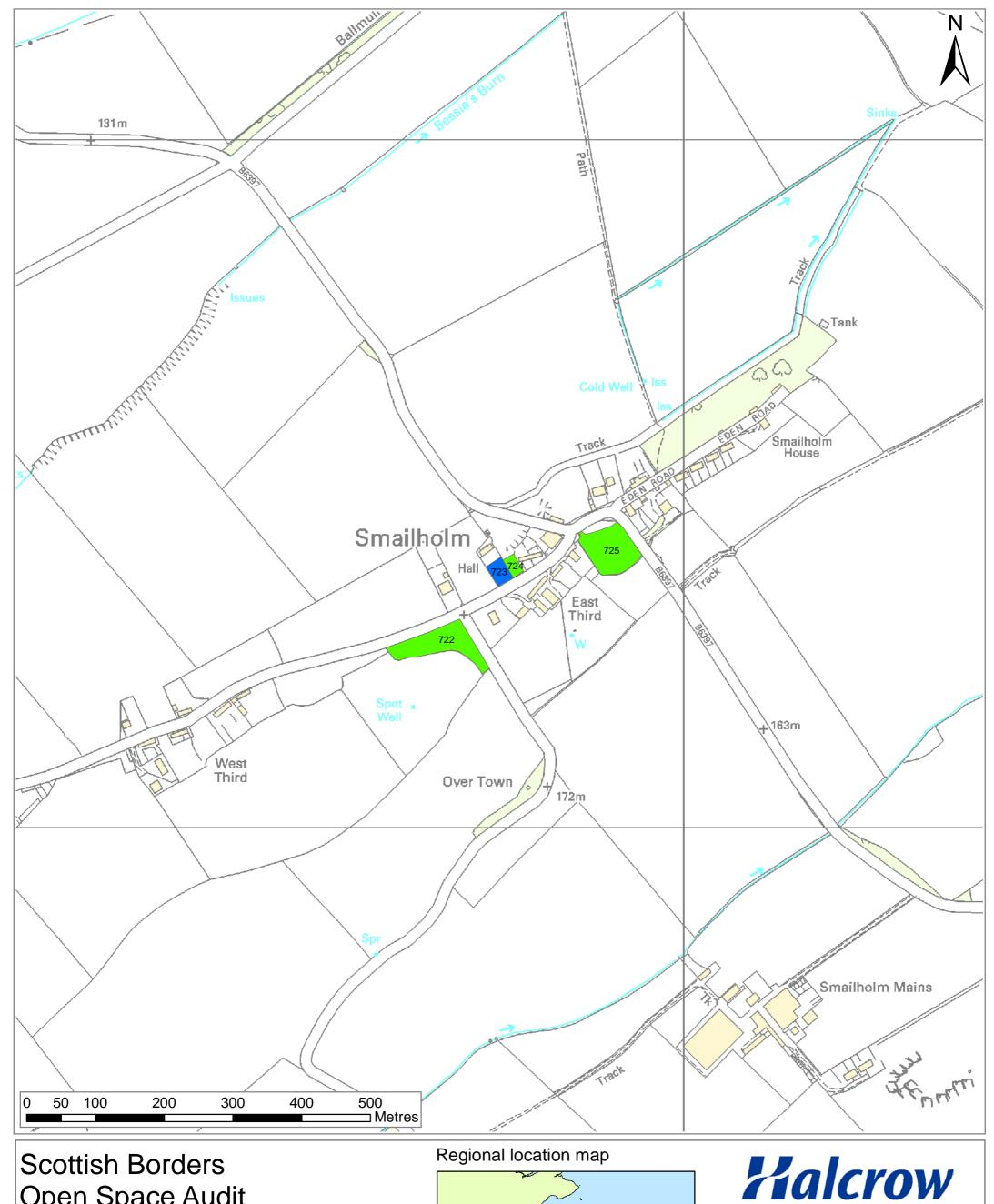
Scottish Borders Open Space Audit Skirling

High Quality/High Value
High Quality/Low Value
Low Quality/High Value
Low Quality/Low Value
Not Scored









Open Space Audit **Smailholm**

High Quality/High Value

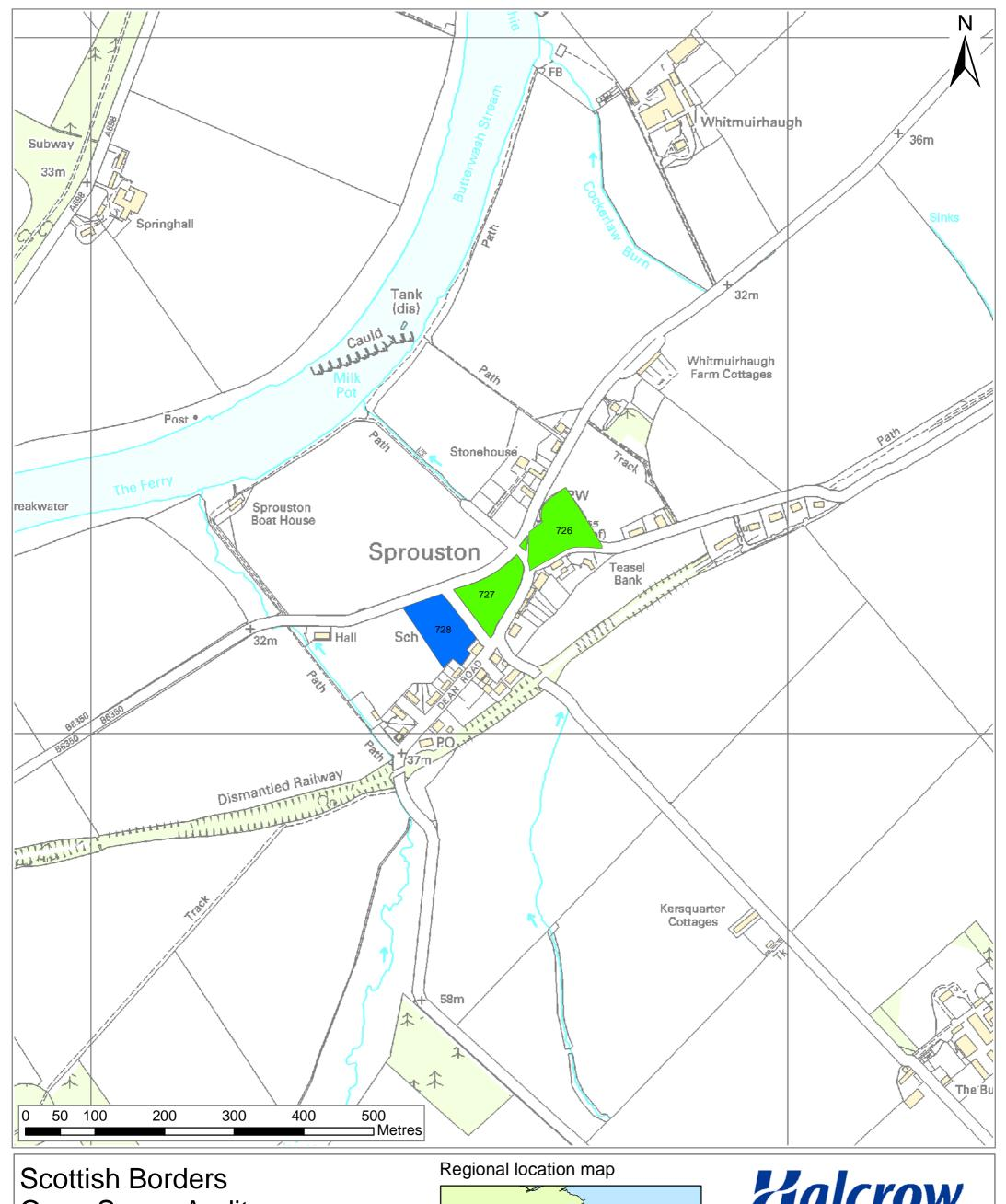
High Quality/Low Value Low Quality/High Value

> Low Quality/Low Value Not Scored







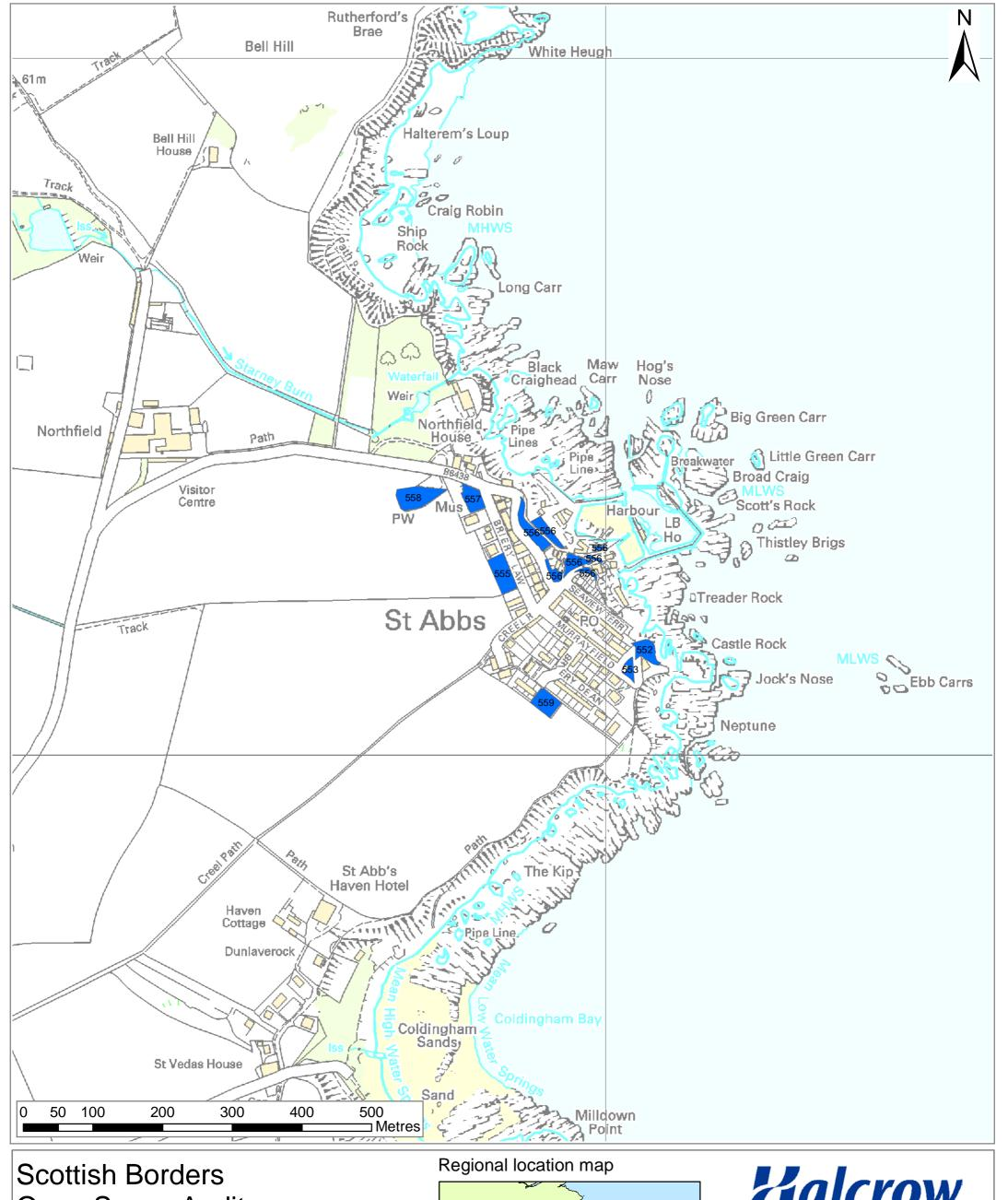


Open Space Audit Sprouston High Quality/High Value High Quality/Low Value Low Quality/High Value Low Quality/Low Value

Not Scored

En and a second an





Open Space Audit St Abbs

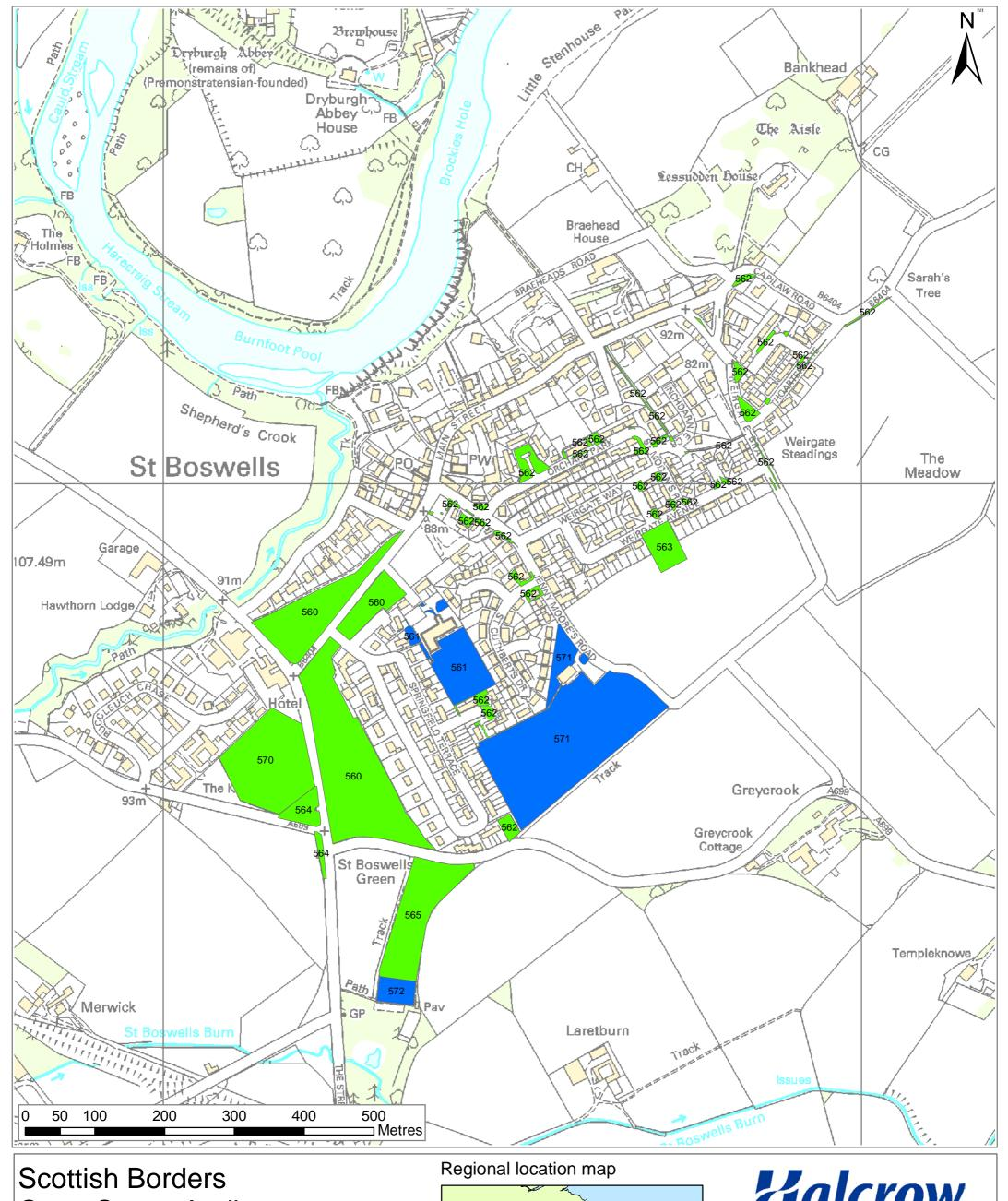
High Quality/High Value High Quality/Low Value Low Quality/High Value Low Quality/Low Value Not Scored





Reproduced by permission of Ordnance Survey on behalf of HMSO. © Crown copyright and database right 2009. All rights reserved.

Ordnance Survey Licence number 100023423.



Open Space Audit St Boswells High Quality/High Value High Quality/Low Value Low Quality/High Value Low Quality/Low Value Not Scored







Scottish Borders Open Space Audit Stichill

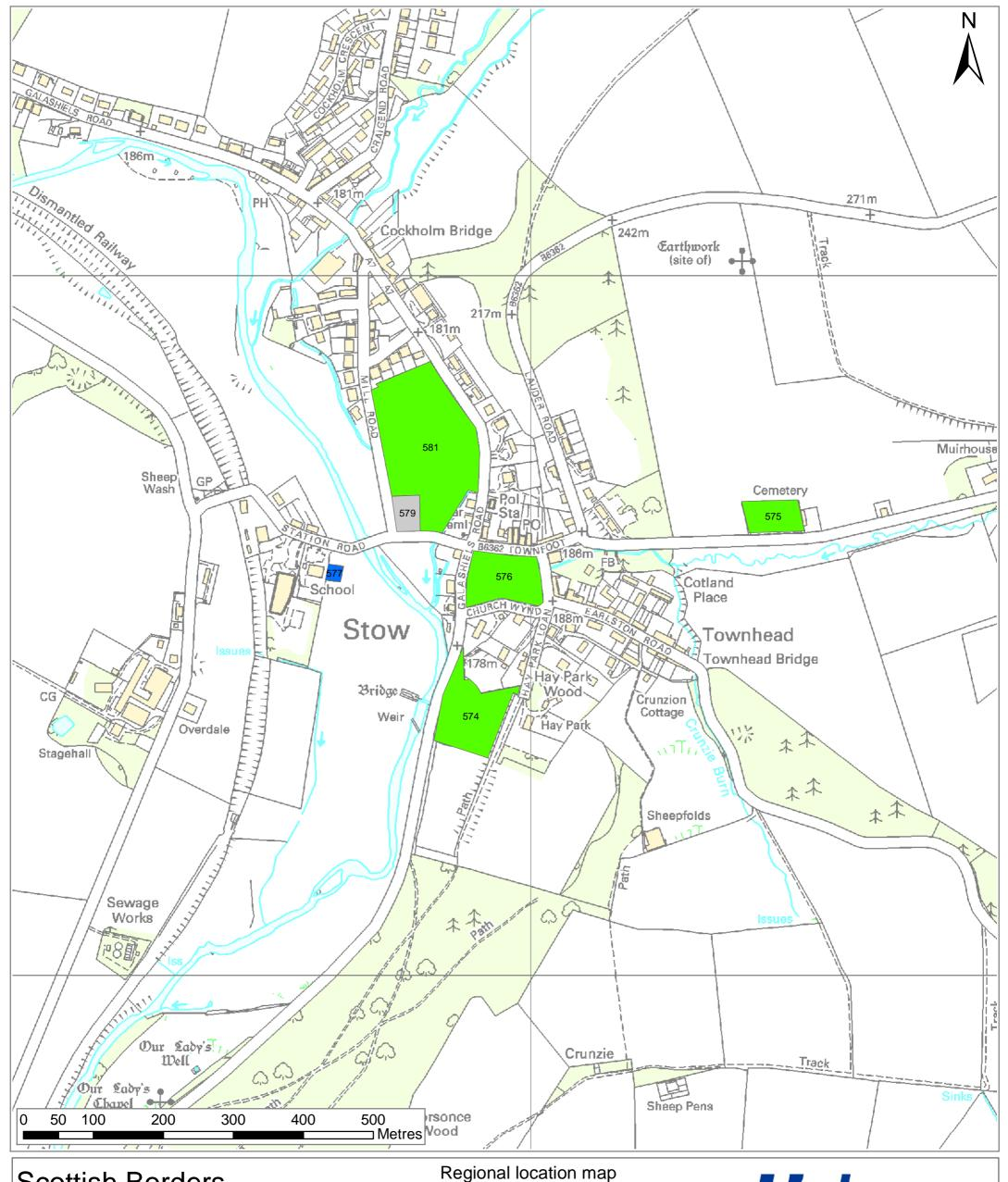
High Quality/High Value
High Quality/Low Value
Low Quality/High Value
Low Quality/Low Value

Not Scored









Scottish Borders Open Space Audit

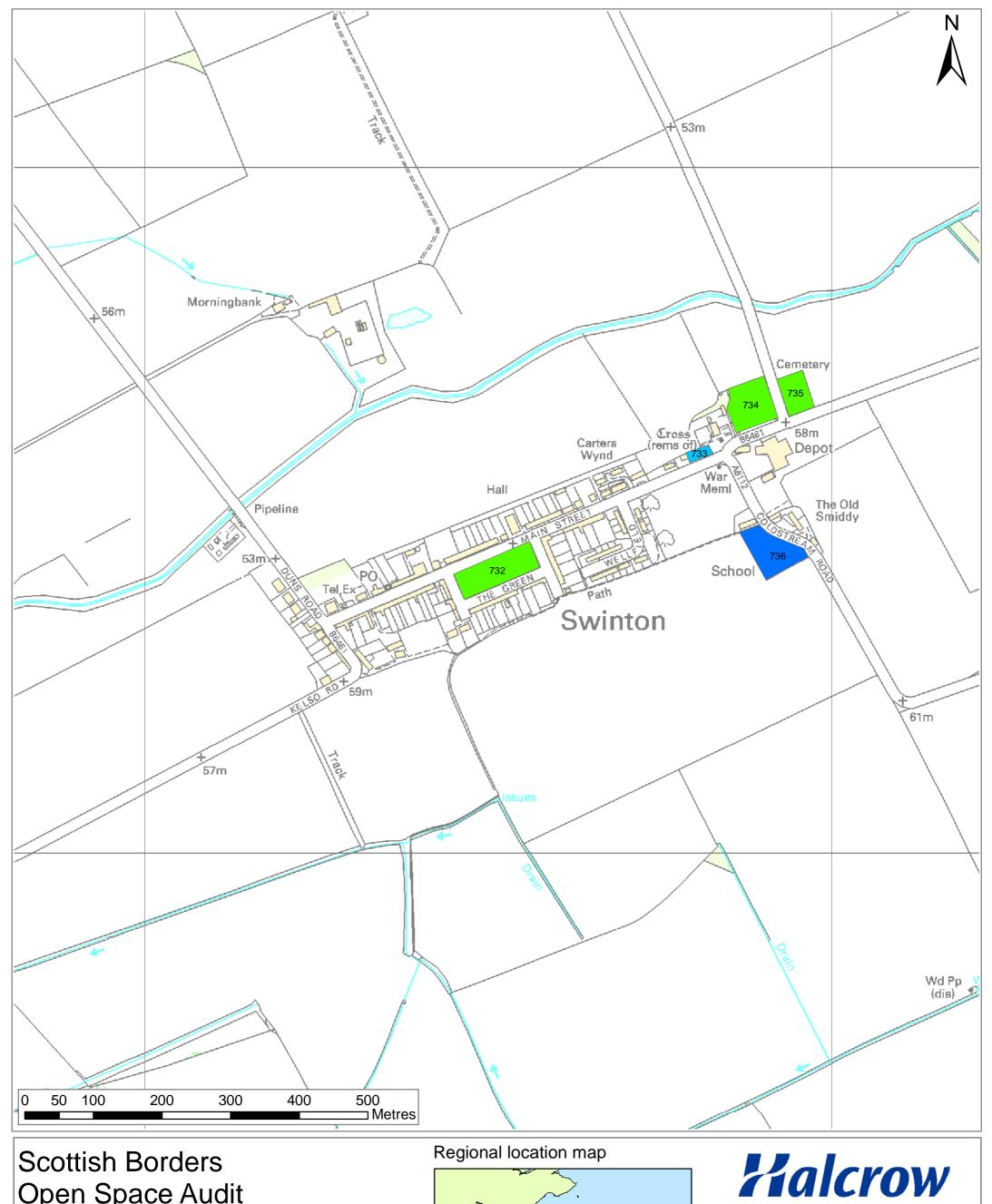
Stow

High Quality/High Value
High Quality/Low Value
Low Quality/High Value
Low Quality/Low Value
Not Scored



Halcrow





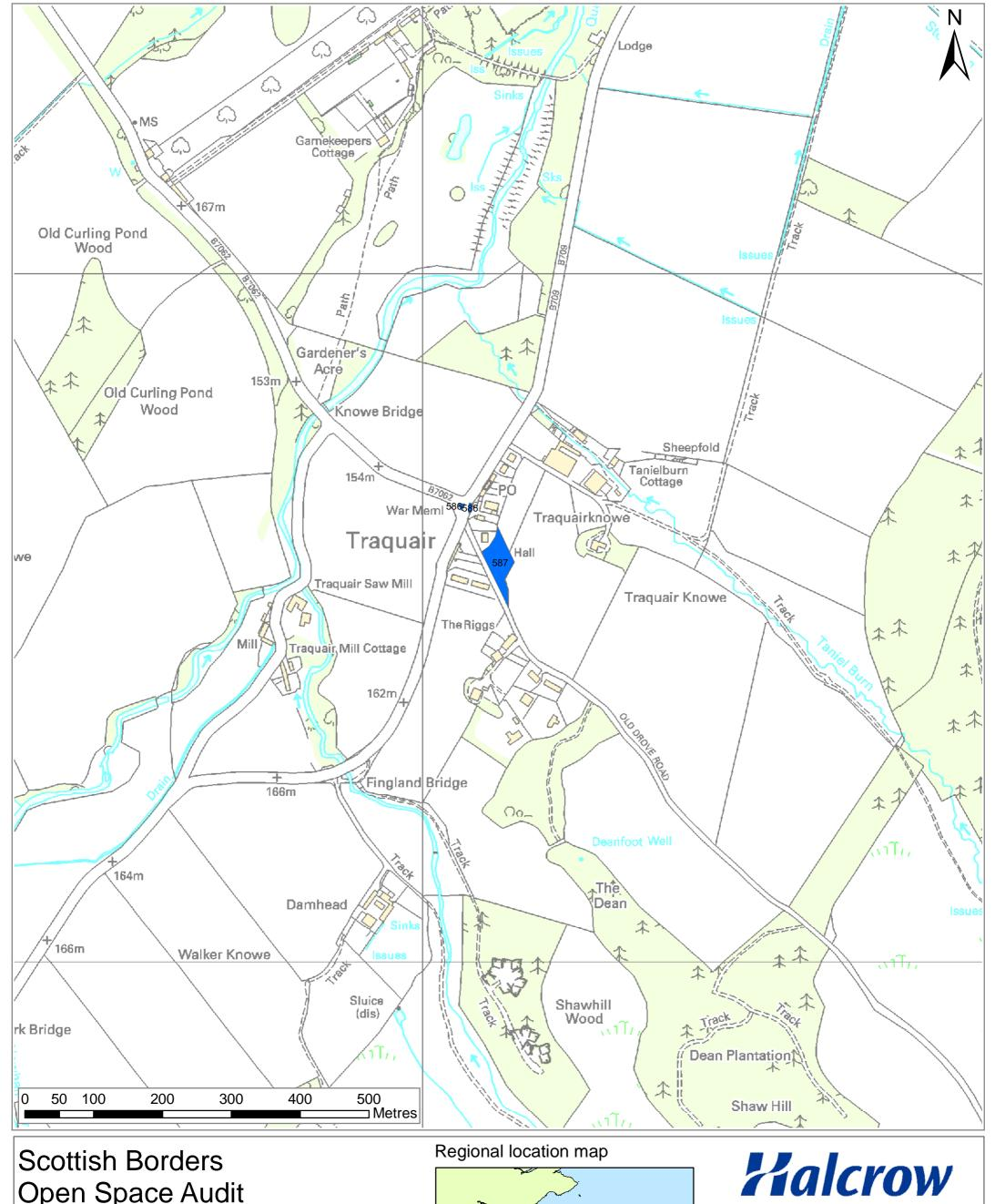
Open Space Audit

Swinton

High Quality/High Value High Quality/Low Value Low Quality/High Value Low Quality/Low Value Not Scored





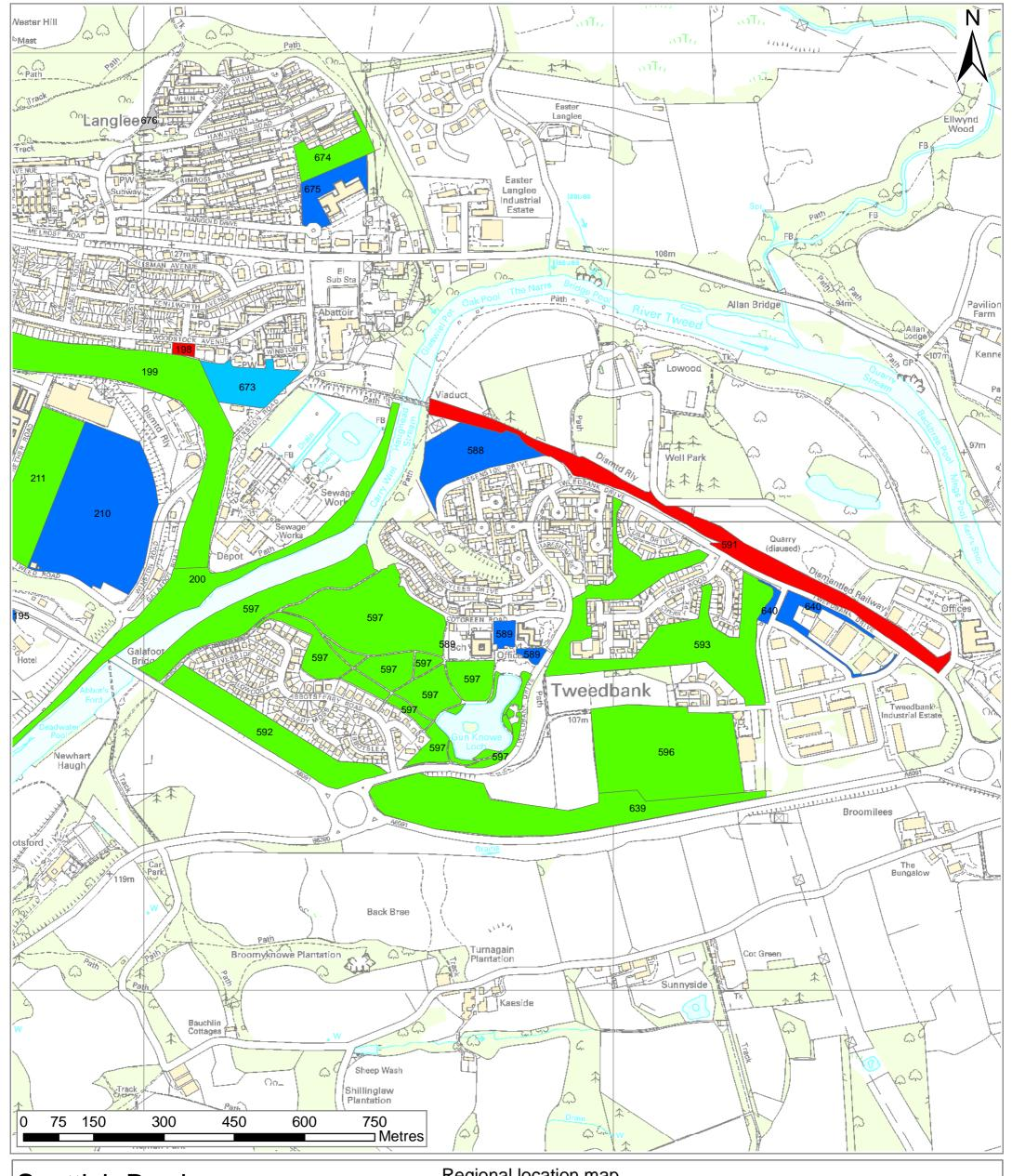


Open Space Audit Traquair

High Quality/High Value High Quality/Low Value Low Quality/High Value Low Quality/Low Value Not Scored







Scottish Borders Open Space Audit **Tweedbank**

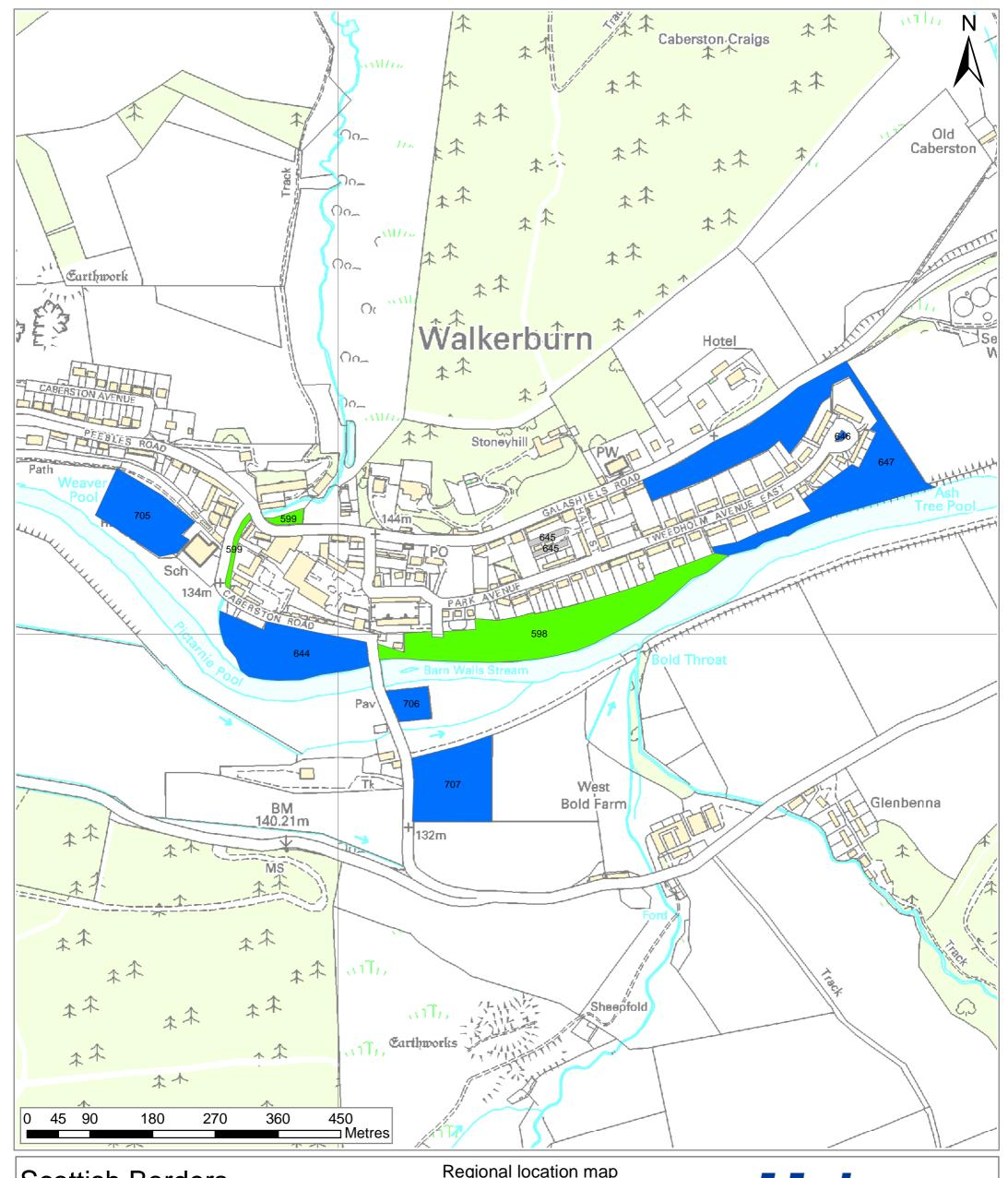
High Quality/High Value High Quality/Low Value Low Quality/High Value Low Quality/Low Value Not Scored

Regional location map









Scottish Borders Open Space Audit Walkerburn

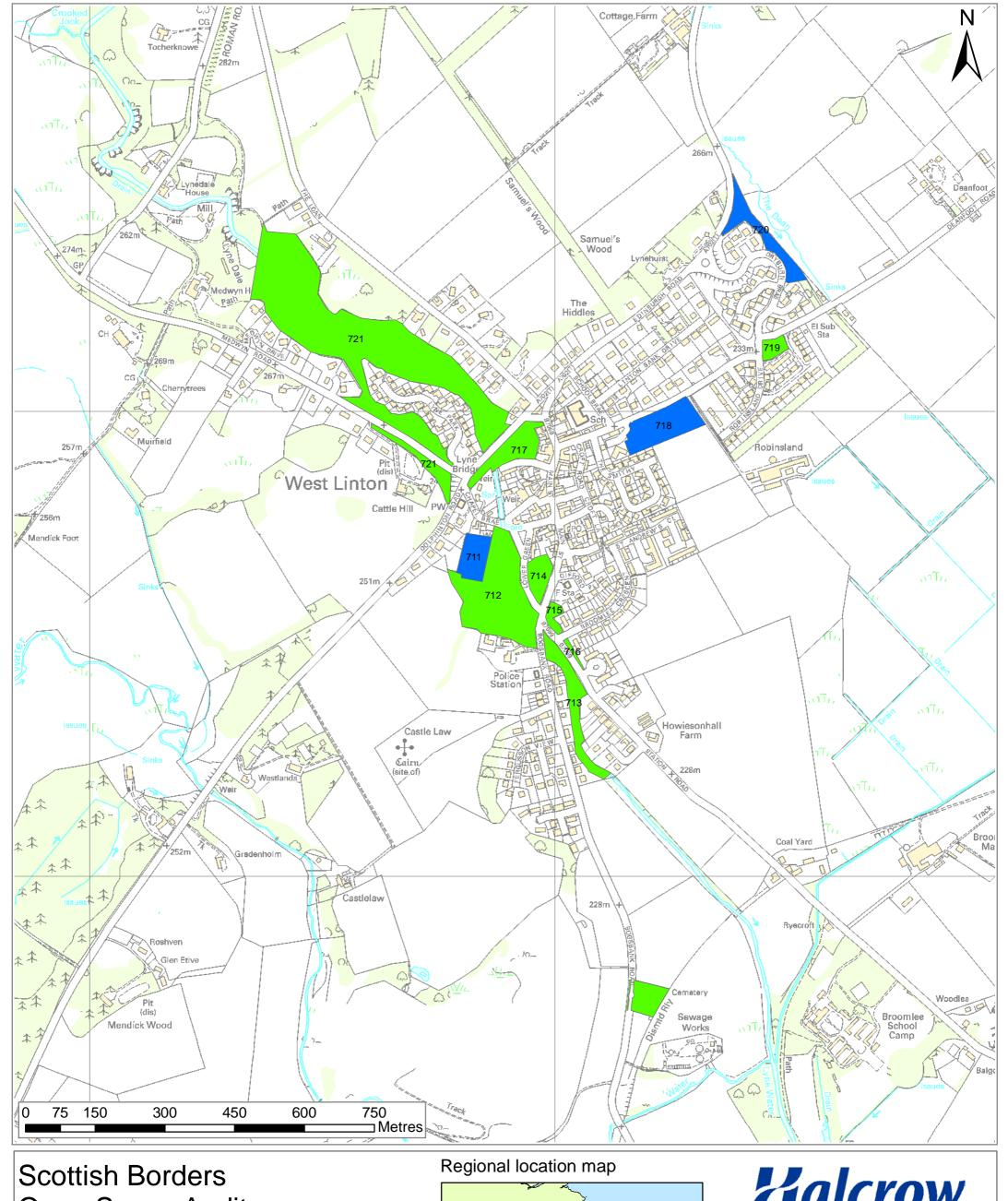
High Quality/High Value High Quality/Low Value Low Quality/High Value Low Quality/Low Value Not Scored

Regional location map









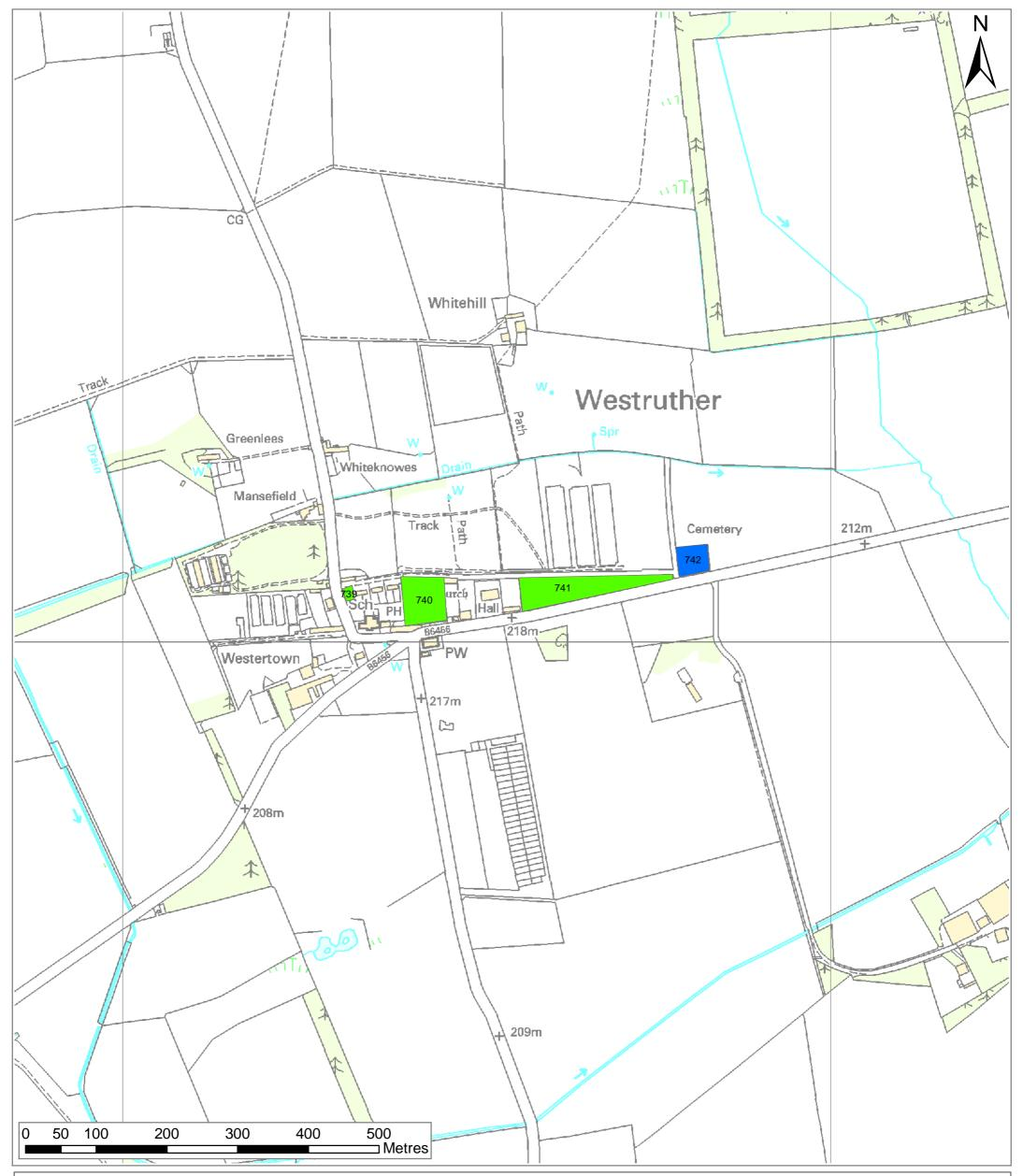
Open Space Audit West Linton

High Quality/High Value High Quality/Low Value Low Quality/High Value Low Quality/Low Value Not Scored









Scottish Borders Open Space Audit Westruther

High Quality/High Value
High Quality/Low Value
Low Quality/High Value
Low Quality/Low Value
Not Scored

Regional location map









Scottish Borders Open Space Audit

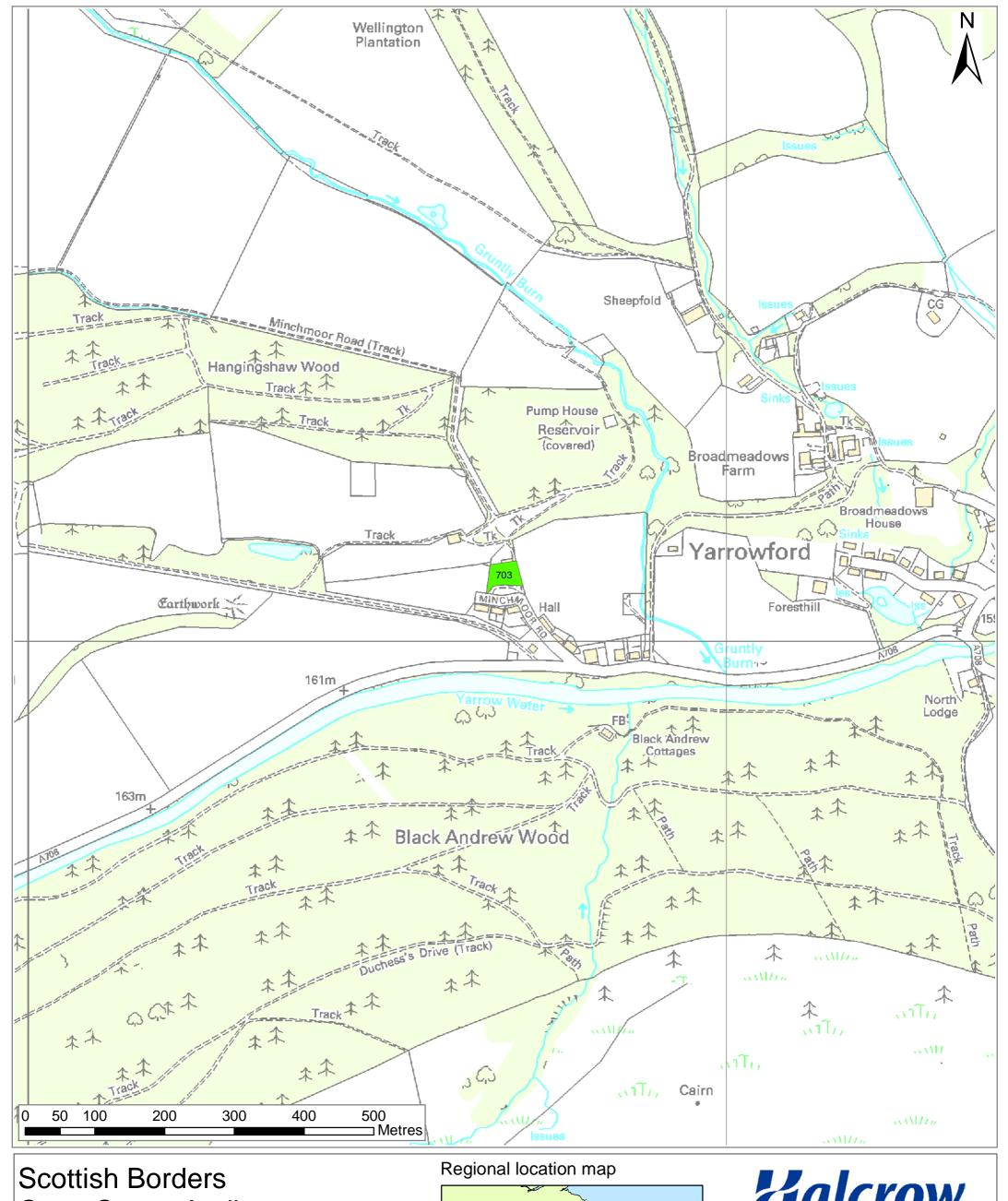
Whitsome

High Quality/High Value
High Quality/Low Value
Low Quality/High Value
Low Quality/Low Value
Not Scored



Halcrow





Open Space Audit Yarrowford High Quality/High Value High Quality/Low Value Low Quality/High Value Low Quality/Low Value Not Scored



