Woodlands - Harestanes Countryside Visitor Centre, by Ancrum near Jedburgh



The Cricket Park (yellow) route

Start and finish: Harestanes

Countryside Visitor Centre car park. Distance: 1mile/1.5km Terrain: Woodland paths, level hard surfaced paths suitable for many wheelchair users with gentle gradient and a few rough patches.

Parking: 4 disabled access parking places. Free parking.

Toilets: Wheelchair access toilet **Facilities:** Harestanes has a large play park, a wildlife garden, a café, indoor games and exhibition gallery. Nearby are independent craft workshops.

Opening times:

Paths, car park and craft shops are open all year.

Centre and play park See www.liveborders.org.uk

1. Follow the yellow route heading North from the Visitor Centre and past the old Cricket Pavillion.

1. 2. 3. 4. 5. 6. 7. 8.

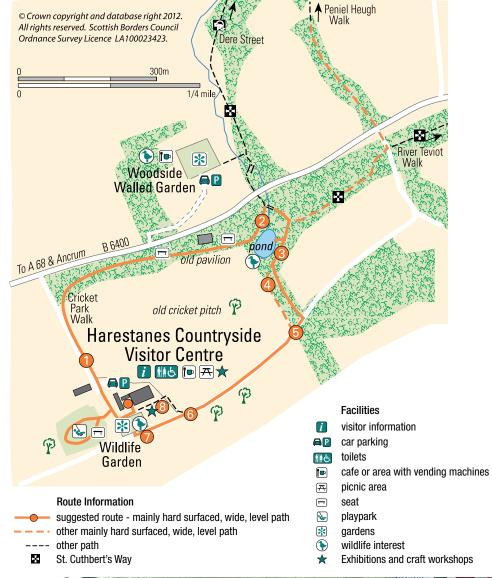
1. Walkers at Harestanes 2. On the woodland path 3. The Old Beeches 4. At the pond 5. Harestanes play area 6. Walkers 7. Poppy in wildlife garden 8. Indoor games

- 2. Turn right and cross a bridge.
- Turn right, and after a short distance you will reach the pond with an easy access viewing platform.
- 4. Go straight ahead at the path junction.
- 5. At the road turn right and go carefully along the estate road.
- 6. At the path junction leading to the craft workshops go straight on.
- 7. Turn right to visit the Wildlife Garden
- 8. Return to the visitor centre area.

Contact Information

www.liveborders.org.uk

For more information: please see the Paths around Jedburgh booklet www.scotborders.gov.uk/walking and St Cuthberts Way www.stcuthbertsway.info





Woodland - Gala Policies Galashiels

walkif

A wide hard surfaced path with low gradients can be followed to a viewpoint.

Start and finish: Gala Policies car park by Galashiels swimming pool. Distance: 1 mile/ 1.6km Terrain: Woodland paths and tracks. Parking: Car park adjacent to the woodland – no special provision Toilets: Nearest wheelchair access RADAR toilets St Johns Street by Bank Street Gardens, Galashiels High Street, and Bus Station, Galashiels.

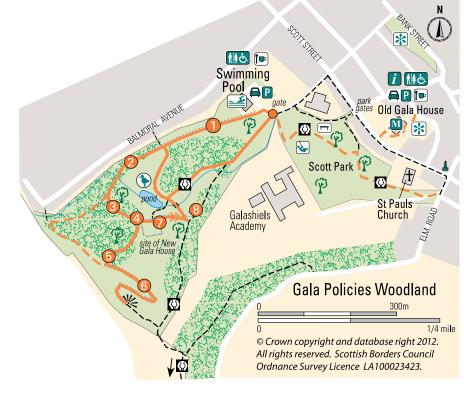
- 1. Go through the gate and up the track.
- 2. Go straight on where a path swings left to the pond.
- 3. Follow the driveway as it sweeps to the left to a path junction before an open area with the mound which was the site of the New Gala House.
- 4. Turn right onto a hard surfaced path which continues into the woods.

- 5. Turn right and follow the path through the woodland to the open meadow area. Continue on gently sloping path as it winds up through the meadow to a viewpoint. From here there are views of the meadow and around the hillsides of the Galashiels area including Gala Hill, Meigle Hill, Langlee Woods, Buckholm Hill and Ladhope Moor.
- 6. Retrace your steps to return to the site of New Gala House.
- At the open area near the house site turn right and follow the wide track straight on the Southern Upland Way. Turn left after a short steep section, to descend gently through the woods and onto a bridge over a burn to reach the ponds.
- Return to the start by the Southern Upland Way or around the pond on boardwalks to return to the main driveway.

Further information: please see Paths around Galashiels booklet. www.scotborders.gov.uk/walking and the Southern Upland Way www.southernuplandway.gov.uk

1. 2. 3. 4. 5. 6. 7. 8.

1. Fingerpost 2,3. Woodland Path 4. Pond dipping at the pond 5. Inkcap fungi 6. Marble Gall on oak 7. The Scott Park Oak 8. St Pauls Church



Route Information

- suggested route mainly hard surfaced, wide, level path
- --- other mainly hard surfaced, wide, level path
- ---- other path
- steep gradient
- wiewpoint viewpoint
- Southern Upland Way

Facilities

- *i* visitor information
- Car parking

- toilets
- **[•**] cafe or area with vending machines
- 🖃 seat
- Se playpark
- gardens
- swimming pool
- () wildlife interest
- M museum
- war memorial



Woodlands - Hirsel Coldstream

walkit

Free entry to countryside paths.

The Black (Crooks) route

Start and finish: Hirsel Courtyard. Distance: 1mile/1.5km Terrain: quiet estate roads, woodland paths.

Parking: small cost for parking (ticket machine). Disabled access parking available.

Toilets: Disabled access toilets on site. Facilities: Woodland walks, picnic area, lake, magnificent trees, courtyard museum, restaurant, childrens play area. The museum in the courtyard includes information on wildlife, estate activities such as forestry, farming and domestic life in the past.

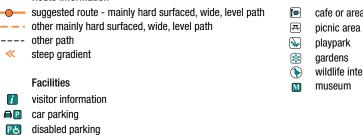
- 1. Turn right from the courtyard by the lake and past the car park.
- 2. Continue to follow the guiet estate roads past many interesting trees.
- 3. Turn right to go along a fairly level woodland path.
- 4. Take care on a short steep section past the walled garden.
- 5. Return to the start on the estate road past the lake.

Web: www.dandaestates.co.uk

For further information: please see Paths around Coldstream booklet. www.scotborders.gov.uk/walking



Route Information



- cafe or area with vending machines
- wildlife interest

1. Coldstream paths 2. Lord Home statue 3. Walkers 4. Peacock Butterfly 5. Courtyard 6. Highland Cattle 7,8. Hirsel paths.



書の

toilets

Woodlands -Gordon Community Woodland

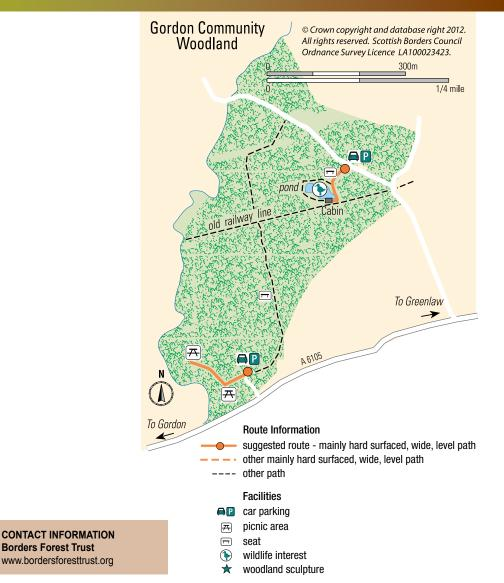
Gordon Community Woodland

Gordon Community Woodland is owned by Gordon Community Woodland Trust and managed in conjunction with Borders Forest Trust. The woodland is mixed broadleaved trees with a large pond, Picnic sites and benches.

There is a stretch of all ability path to a picnic area. This path is suitable for assisted wheelchair users and starts at the main car park on the A6105. Other low level woodland paths go through the woodland area you will see these on the map-board at the car park. You will find Gordon Community Woodland 1 mile east of Gordon village on the A6105; the main car park is marked by a large stone plinth.



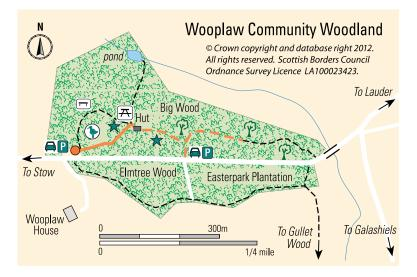
Tortoiseshell on knapweed





1. Gordon Community Woodland 2. Easy Access path 3. Pond plants 4. Boardwalk to Pond 5. Pond dipping 6. Path 7. Spear thistle 8 Picnic table.





	Route Information		Facilit
	suggested route - mainly hard surfaced, wide, level path	i	visitor
	other path	AP	car pa
×	viewpoint	P۵	disabl

	Facilities
i	visitor information
P	car parking
РĠ	disabled parking
#6	toilets
∎	cafe or area with vending machines
Æ	picnic area
-	seat
~	playpark

st gardens

 \star other place of interest

Woodland 5

Woodlands - Wooplaw Community Woodland

Wooplaw Community Woodland was the first community woodland in Britain. Wooplaw has a log cabin, totem poles, ponds, a stream, picnic tables, paths and sculptures. Community activities are regularly held within the woodland.

A 750m section of the path network that runs from the Axehead car park past the log cabin and into Big Wood has been established to an easy access path suitable for some assisted wheel chair users.

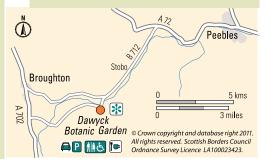
Wooplaw Community Woodlands is located roughly equidistant between Stow, Lauder and Galashiels. Grid reference for main car park at Axehead is NT 503 421.There is an audio nature trail available as a smart phone application. **Visit: www.wooplaw.org**

CONTACT INFORMATION Borders Forest Trust www.bordersforesttrust.org

Woodland 6

Woodlands - Dawyck Botanic Garden

Dawyck Botanic Garden is 28 miles south of Edinburgh on the B712, around 8 miles southwest of Peebles in the Scottish Borders. There is a large visitor centre with toilets and a café that has large windows that look on to the gardens. There is also a studio for exhibitions and short films. Entry charge to gardens. Disabled visitors are welcome and a short wheelchair accessible route may be followed. Ask for more information.



CONTACT INFORMATION Dawyck Botanic Garden Stobo Near Peebles Scottish Borders EH45 9JU tel: 01721 760 254 email: dawyck@rbge.org.uk visit: www.rbge.org.uk/dawyck

1. Wooplaw 2,3. Woodland Art 4. Totem Pole Wooplaw 5. Polypody fern 6. Dawyck Botanic Garden 7. Dawyck Visitor Centre.



Woodlands - Bowhill House & Country Estate

Bowhill House & Country Estate

is situated 3 miles west of Selkirk on the A708. The Estate has a variety of tarmac roads and tracks which may be accessible for wheelchair users with assistance; some are too steep for nonassisted access. Parties of people with disabilities may arrange to drive around the woodlands and lochs in a vehicle or arrange a group ramble with the Countryside Ranger. Entrance charges apply during open season.

Facilities: Victorian kitchen, shop, tearoom all located within the courtyard, adventure playground, theatre. Bowhill House is wheelchair accessible. For opening dates see website. Parking: Disabled access parking –

wheelchair users may park in front of Bowhill House.

Toilets: wheelchair access toilet. Opening dates are between spring and autumn details on website www.bowhillhouse.co.uk Start: Bowhill House 1. Make your way from Bowhill House to the Courtyard.

- 2. After visiting the courtyard, at the Courtyard entrance, continue on the road.
- 3. At a road junction go straight on to reach the adventure play park.
- 4. Retrace your steps
- 5. There is a path around the Upper Loch - follow the road down a steep slope from point 3.

The path around the loch is a fairly level countryside path The road is tarmac.

CONTACT INFORMATION Buccleuch Ranger Service Buccleuch Living Heritage Trust Bowhill Selkirk TD7 5ET tel: 01750 22204 email: bht@buccleuch.com

1. Bowhill House 2. Bowhill Loch 3. Alder 4. Tortoiseshell Butterfly 5. Bowhill House 6. Polypody Fern

© Crown copyright and database right 2012. All rights reserved. Scottish Borders Council Ordnance Survey Licence LA100023423. To Newark Castle K (ruin) Bowhill House and The Ladies Walk **Country Estate** 1 110 🖚 🖚 Courtyard PS AP 100 Bowhill House To the Lower Noods Loch SV.

Route Information

- error suggested route mainly hard surfaced, wide, level path
- ---- other path
- wiewpoint 📈

Facilities

- visitor information
- Car parking
- Pb disabled parking
- toilets
- cafe or area with vending machines
- □ picnic area
- 🖃 seat
- を playpark
- 🗱 gardens
- ★ other place of interest

